
Epping Forest District Council

### E1.5 Results of Stage 3 and Stage 8.3 Assessment



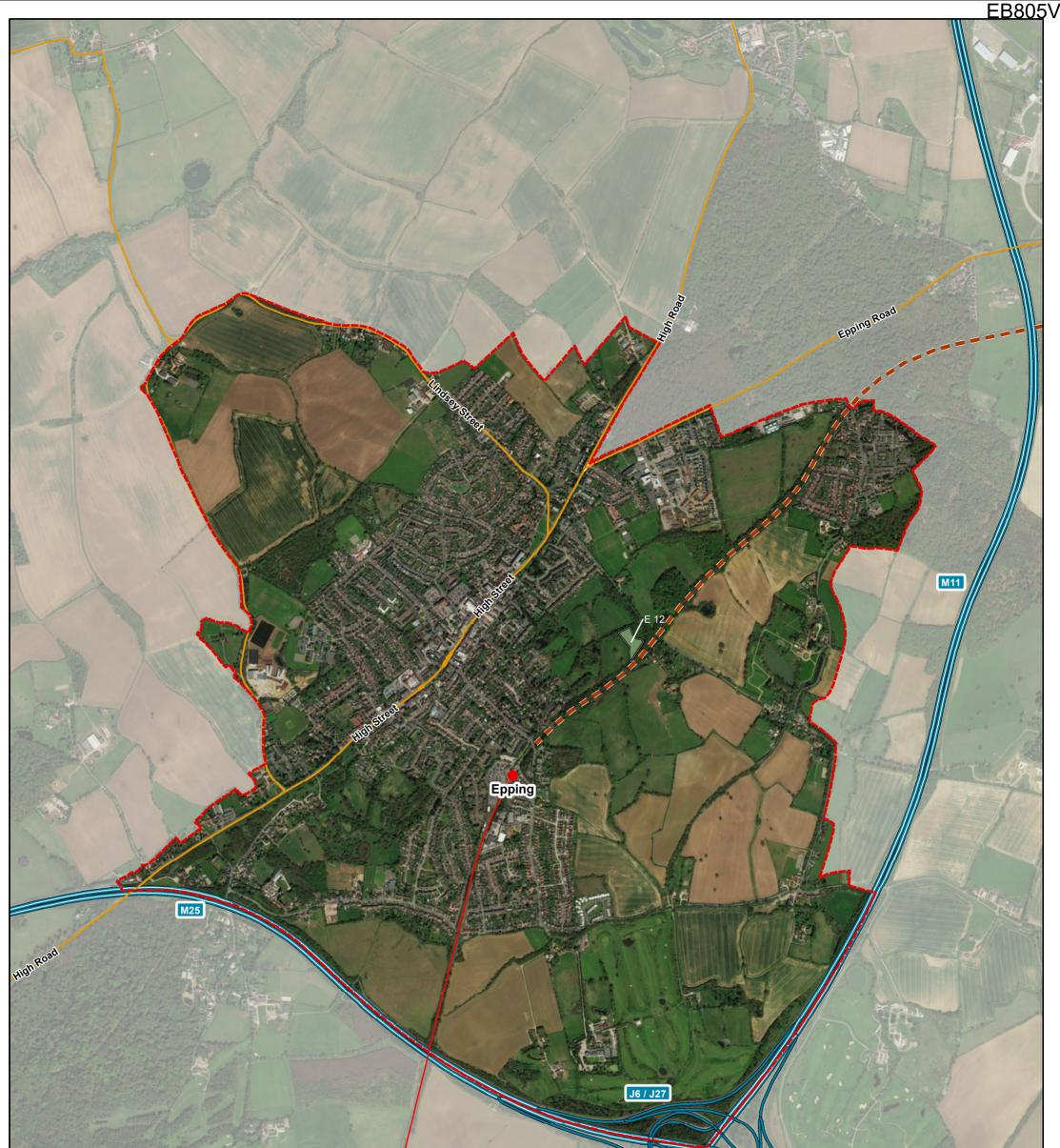
Epping Forest District Local Plan Report on Site Selection

### Legend - Stage 3/Stage 8.3 Traveller Maps



### Basemap





Coppice Row		Theydon Bois	
Report on Site Selection	Drawing No. EFDC-S3T-0001-Rev2	<b>Content</b> Results of Stage 3 and Stage 8.3 Assessment for Traveller Sites in Epping	Legend
ARUP	Date: March 2018	Source: Esri, DigitalGlobe, GeoEye, Earthstar Geographics, CNES/Airbus DS, USDA, USGS, AEX, Getmapping, Aerogrid, IGN, IGP, swisstopo and the GIS User Community.	Site proceeds to Stage 4/Stage 8.4
Epping Forest District Council	Scale: 1:15,000 @A3	USGS, AEX, Getmapping, Aerogrid, IGN, IGP, swisstopo and the GIS User Community. Contains Ordnance Survey & Royal Mail Data (c) Crown Copyright & Database Right 2016 EFDC License No: 100018534 2016	Parish Boundary E79

### ARUP Appendix E1.5 Results of Stage 3 and Stage 8.3 Assessment for Traveller Sites in Epping

Site Reference	Site Address	Parish	Primary Use	1. Site entirely located outside Settlement Buffer Zones	2. Site entirely constrained by Flood Risk Zone 3B		4. Site is entirely constrained by County owned or managed wildlife site or Council owned or managed Local Nature Reserve				Stage 3 /Stage 8.3 Result	Stage 3/Stage 8.3 Justification
E 12	South of Standards Hill, north-west of Epping rail line	Epping	Traveller	No	No	No	No	No	No	No	Proceed	Site is entirely or partially unconstrained by Major Policy constraints.



North Weald		720		A Ongar	
	1000 /			- Cingan	
			h		

Report on Site Selection	Drawing No. EFDC-S3T-0002-Rev2	Content Results of Stage 3 and Stage 8.4 Assessment for	Legend
ARUP	Date: March 2018	Traveller Sites in Moreton, Bobbingworth and the Lavers Source: Esri, DigitalGlobe, GeoEye, Earthstar Geographics, CNES/Airbus DS, USDA, USGS, AEX, Getmapping, Aerogrid, IGN, IGP, swisstopo and the GIS User Community.	Site proceeds to S
Epping Forest District Council	Scale: 1:25,000 @A3	Contains Ordnance Survey & Royal Mail Data (c) Crown Copyright & Database Right 2016 EFDC License No: 100018534 2016	This legend shows only key map symbology.

Stage 4/Stage 8.4

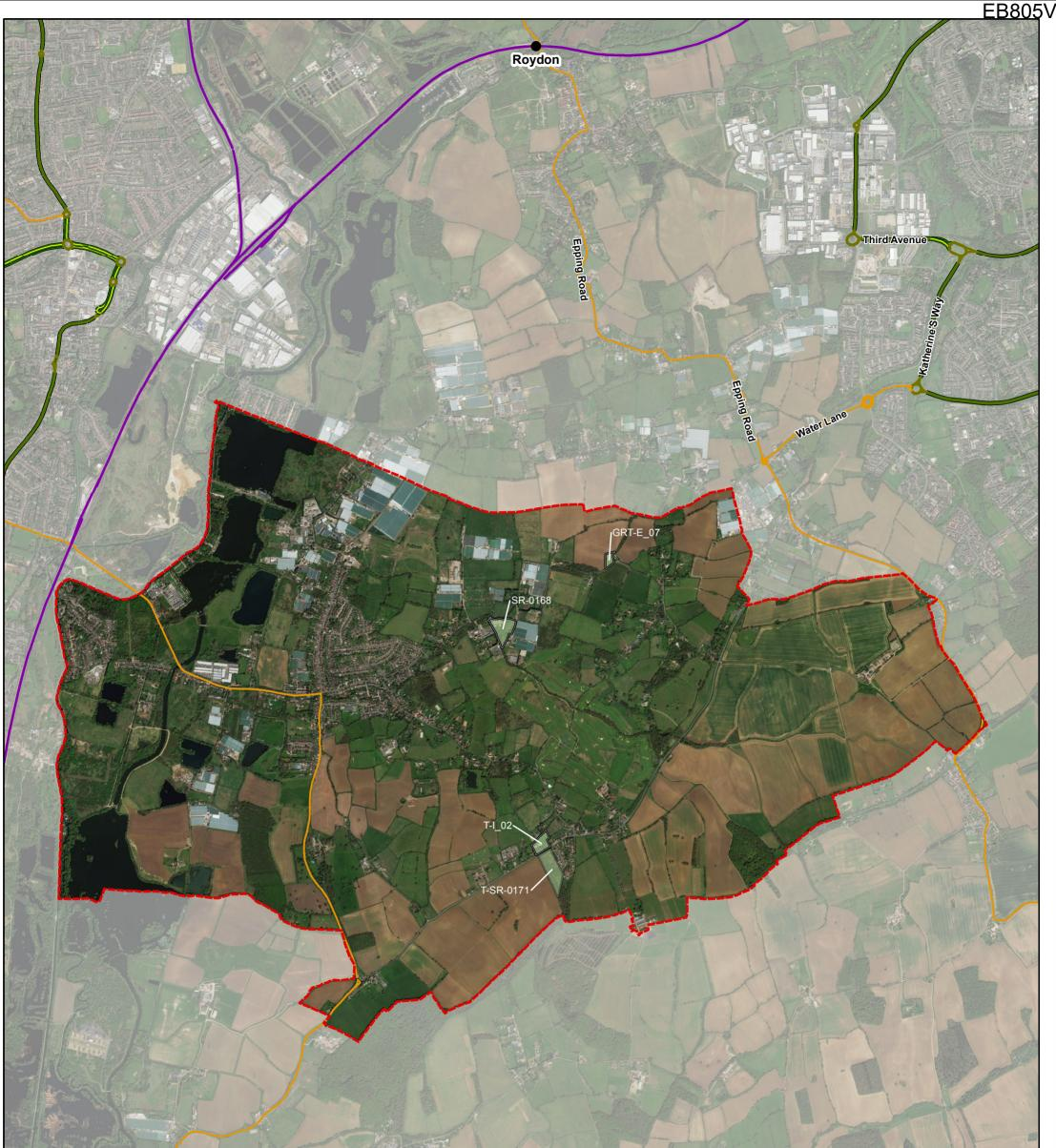
gy. A full legend can be found at the beginning of the Appendix.

Ν

E81

### ARUP Appendix E1.5 Results of Stage 3 and Stage 8.3 Assessment for Traveller Sites in Moreton, Bobbingworth and the Lavers

Site Reference	Site Address	Parish	Primary Use	1. Site entirely located outside Settlement Buffer Zones	2. Site entirely constrained by Flood Risk Zone 3B		4. Site is entirely constrained by County owned or managed wildlife site or Council owned or managed Local Nature Reserve		6. Site entirely constrained by HSE Consultation Zones Inner Zone	Overall	Stage 3 /Stage 8.3 Result	Stage 3/Stage 8.3 Justification
GRT-I_09	Lakeview, Moreton	Moreton, Bobbingworth and the Lavers	Traveller	No	No	No	No	No	No	No	Proceed	Site is entirely or partially unconstrained by Major Policy constraints.



					A H
			Y	La Kite of	A A A
	SI	P-12			APT THE
a sha			2027		The Te
a ferral	AANU	Drawing No.			1/0 1. 2 10 0

Report on Site Selection	Drawing No. EFDC-S3T-0003-Rev2	Content Results of Stage 3 and Stage 8.3 Assessment for Traveller Sites in Nazeing	Legend	i
	Date: March 2018			Site
ARUP		Source: Esri, DigitalGlobe, GeoEye, Earthstar Geographics, CNES/Airbus DS, USDA, USGS, AEX, Getmapping, Aerogrid, IGN, IGP, swisstopo and the GIS User Community.	()	Paris
Epping Forest District Council	Scale: 1:25,000 @A3	Contains Ordnance Survey & Royal Mail Data (c) Crown Copyright & Database Right 2016 EFDC License No: 100018534 2016		
			This legend sh	nows only

Site proceeds to Stage 4/Stage 8.4

Parish Boundary

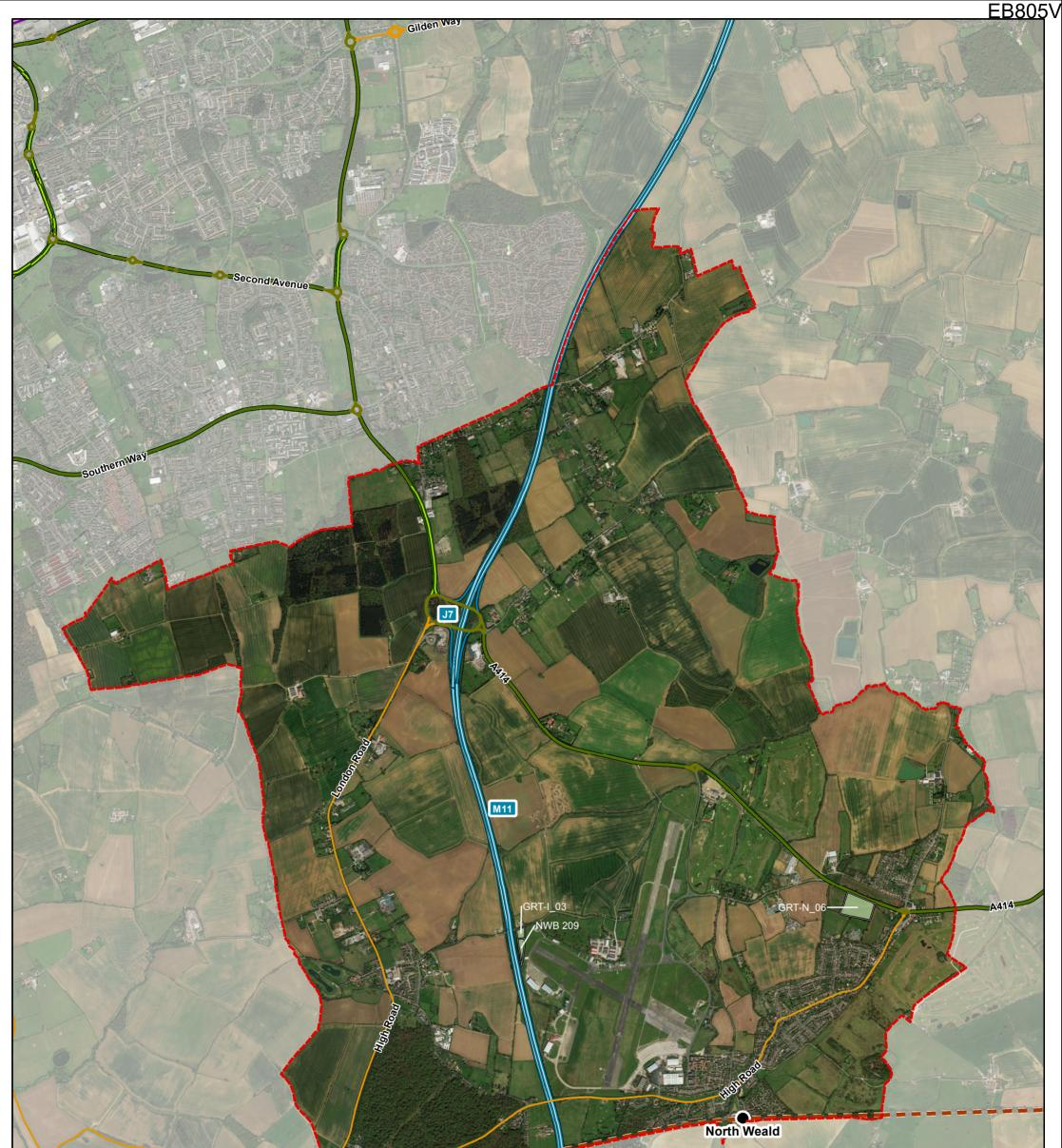
E83

Ν

This legend shows only key map symbology. A full legend can be found at the beginning of the Appendix.

### ARUP Appendix E1.5 Results of Stage 3 and Stage 8.3 Assessment for Traveller Sites in Nazeing

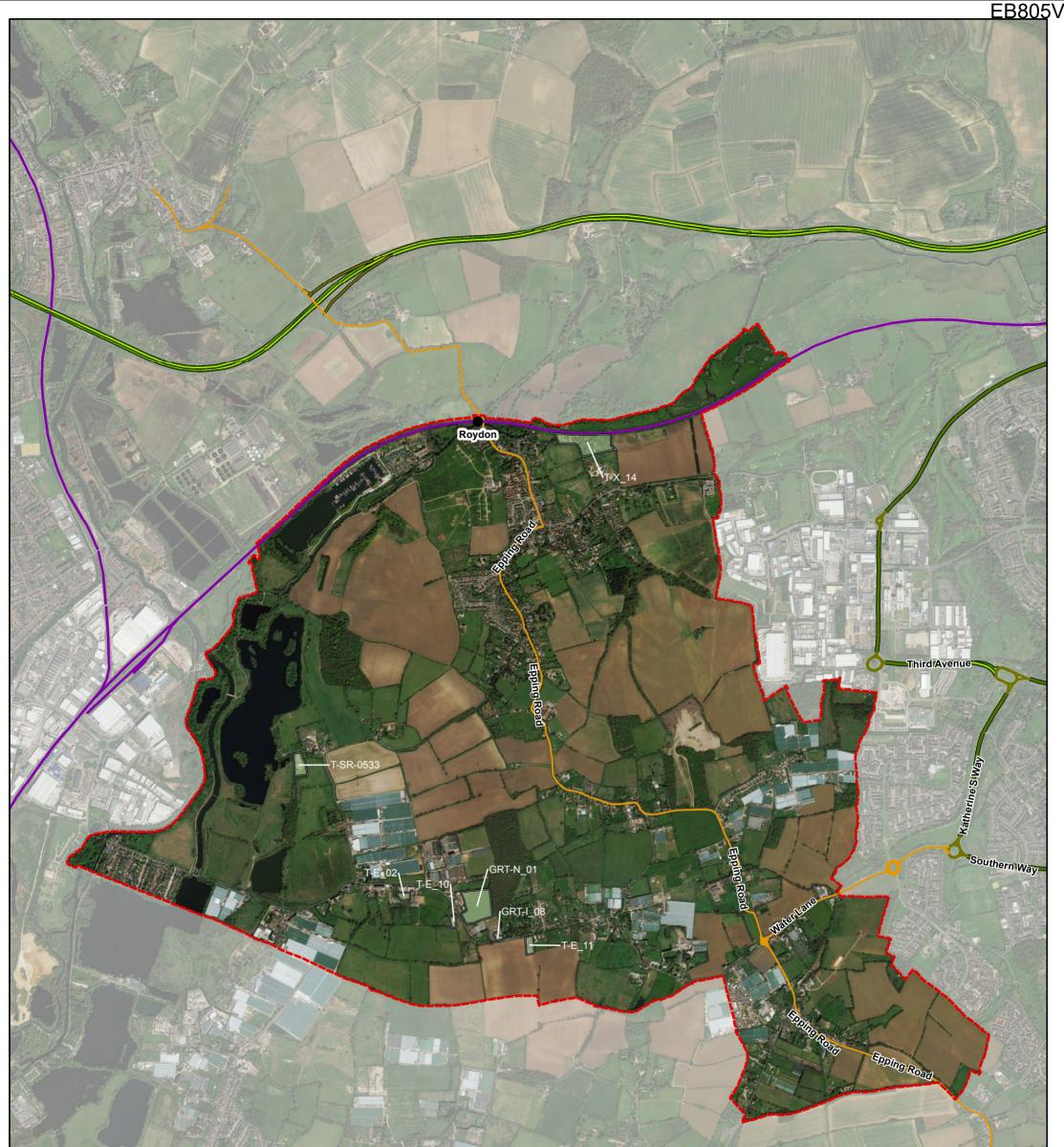
Site Reference	Site Address	Parish	Primary Use	1. Site entirely located outside Settlement Buffer Zones	2. Site entirely constrained by Flood Risk Zone 3B	3. Sites is entirely constrained by an internationally designated sites of importance for biodiversity	4. Site is entirely constrained by County owned or managed wildlife site or Council owned or managed Local Nature Reserve	5. Site entirely constrained by Epping Forest and its Buffer Land	6. Site entirely constrained by HSE Consultation Zones Inner Zone	Overall	Stage 3 /Stage 8.3 Result	Stage 3/Stage 8.3 Justification
GRT-E_07	Stoneshot View, Nazeing	Nazeing	Traveller	No	No	No	No	No	No	No	Proceed	Site is entirely or partially unconstrained by Major Policy constraints.
SR-0168	Green Leaves Nursery, Hoe Lane, Nazeing, Waltham Abbey, EN9	Nazeing	Traveller	No	No	No	No	No	No	No	Proceed	Site is entirely or partially unconstrained by Major Policy constraints.
T-I_02	James Mead, Waltham Road, Long Green, Nazeing, Essex, EN9 2LU	Nazeing	Traveller	Yes	No	No	No	No	No	No	Proceed	Site is entirely or partially unconstrained by Major Policy constraints.
T-SR-0171	Land at The Meadows, Carters Mead, Waltham Road, Nazeing, Essex, EN9 2LX	Nazeing	Traveller	Yes	No	No	No	No	No	No	Proceed	Site is entirely or partially unconstrained by Major Policy constraints.



BLIMY LAINO	Linces Siles, Hill Steel	ERINGBOOK	
Report on Site Selection	Drawing No. EFDC-S3T-0004-Rev2	<b>Content</b> Results of Stage 3 and Stage 8.3 Assessment for Traveller Sites in North Weald Bassett	Legend Site proceeds to Stage 4/Stage 8.4
ARUP	Date: March 2018	Source: Esri, DigitalGlobe, GeoEye, Earthstar Geographics, CNES/Airbus DS, USDA, USGS, AEX, Getmapping, Aerogrid, IGN, IGP, swisstopo and the GIS User Community.	Parish Boundary
Epping Forest District Council	Scale: 1:25,000 @A3	Contains Ordnance Survey & Royal Mail Data (c) Crown Copyright & Database Right 2016 EFDC License No: 100018534 2016	E85 This legend shows only key map symbology. A full legend can be found at the beginning of the Appendix.

## ARUP Appendix E1.5 Results of Stage 3 and Stage 8.3 Assessment for Traveller Sites in North Weald Bassett

Site Reference	Site Address	Parish	Primary Use	1. Site entirely located outside Settlement Buffer Zones	2. Site entirely constrained by Flood Risk Zone 3B	3. Sites is entirely constrained by an internationally designated sites of importance for biodiversity	4. Site is entirely constrained by County owned or managed wildlife site or Council owned or managed Local Nature Reserve		6. Site entirely constrained by HSE Consultation Zones Inner Zone	Overall	Stage 3 /Stage 8.3 Result	Stage 3/Stage 8.3 Justification
GRT-I_03	Small Meadow, Thornwood	North Weald Bassett	Traveller	No	No	No	No	No	No	No	Proceed	Site is entirely or partially unconstrained by Major Policy constraints.
GRT-N_06	West of Tylers Green, North Weald Bassett	North Weald Bassett	Traveller	No	No	No	No	No	No	No	Proceed	Site is entirely or partially unconstrained by Major Policy constraints.
NWB 209	South of Weald Hall Lane, east of M11	North Weald Bassett	Traveller	No	No	No	No	No	No	No	Proceed	Site is entirely or partially unconstrained by Major Policy constraints.

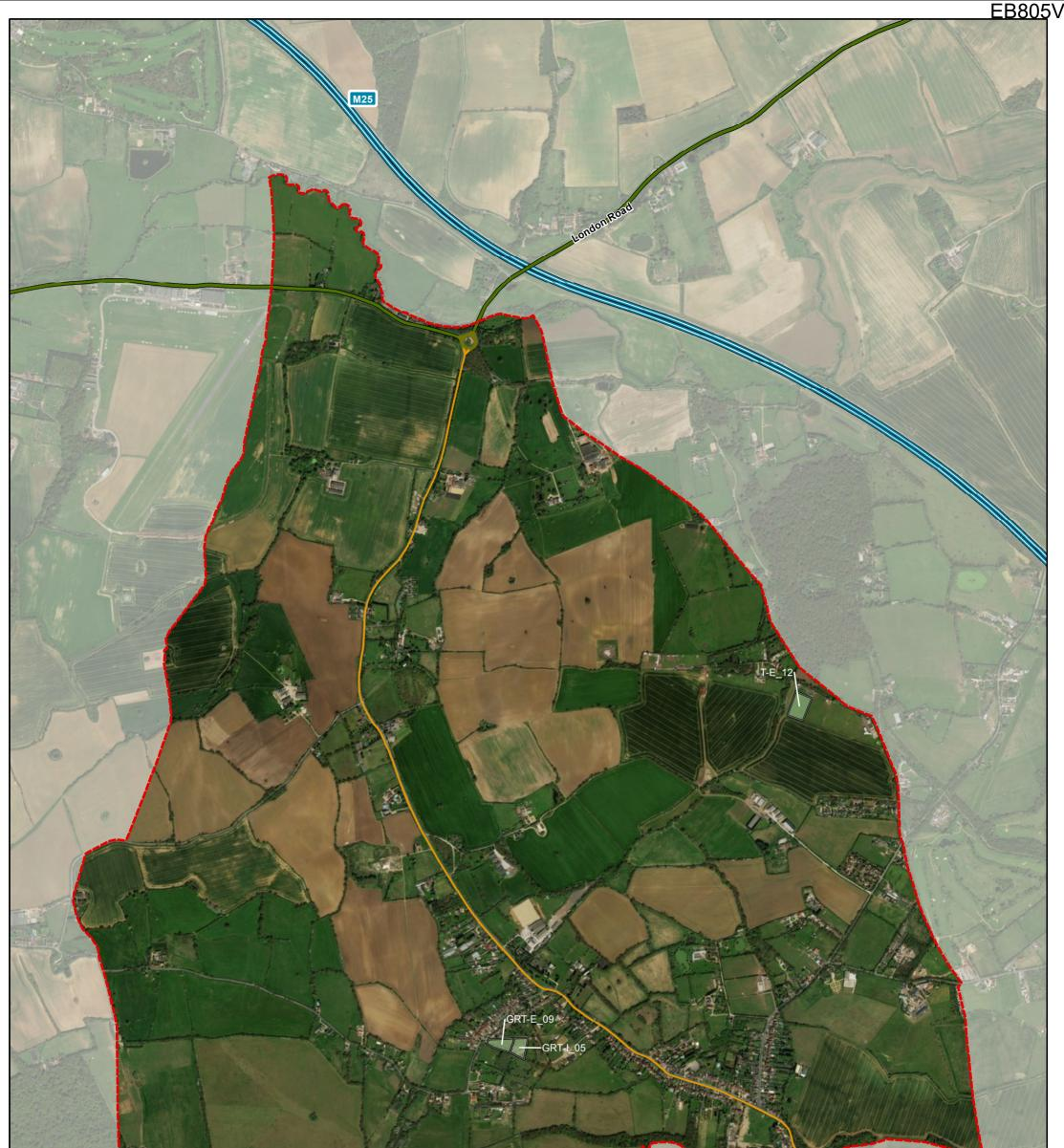


	4.			
Report on Site Selection	Drawing No. EFDC-S3T-0005-Rev2	Content Results of Stage 3 and Stage 8.3 Assessment for Traveller Sites in Roydon	Legend	
ARUP	Date: March 2018	Source: Esri, DigitalGlobe, GeoEye, Earthstar Geographics, CNES/Airbus DS, USDA,	Site proceeds to Stage 4/Stage 8.4	N
Epping Forest District Council	Scale: 1:20,000 @A3	USGS, AEX, Getmapping, Aerogrid, IGN, IGP, swisstopo and the GIS User Community. Contains Ordnance Survey & Royal Mail Data (c) Crown Copyright & Database Right 2016 EFDC License No: 100018534 2016	This legend shows only key map symbology. A full legend can be found at the beginning of the Appendix.	E87

	S ALT	
F.BARS		

### ARUP Appendix E1.5 Results of Stage 3 and Stage 8.3 Assessment for Traveller Sites in Roydon

Site Reference	Site Address	Parish	Primary Use	1. Site entirely located outside Settlement Buffer Zones	2. Site entirely constrained by Flood Risk Zone 3B	3. Sites is entirely constrained by an internationally designated sites of importance for biodiversity	4. Site is entirely constrained by County owned or managed wildlife site or Council owned or managed Local Nature Reserve	5. Site entirely constrained by Epping Forest and its Buffer Land	6. Site entirely constrained by HSE Consultation Zones Inner Zone	Overall	Stage 3 /Stage 8.3 Result	Stage 3/Stage 8.3 Justification
GRT-I_08	Sons Nursery, Hamlet Hill	Roydon	Traveller	No	No	No	No	No	No	No	Proceed	Site is entirely or partially unconstrained by Major Policy constraints.
GRT-N_01	Paradise Farm, Hamlet Hill	Roydon	Traveller	No	No	No	No	No	No	No	Proceed	Site is entirely or partially unconstrained by Major Policy constraints.
T-E_02	Tomary, Hamlet Hill, Roydon, Essex, CM19 5JY	Roydon	Traveller	No	No	No	No	No	No	No	Proceed	Site is entirely or partially unconstrained by Major Policy constraints.
Т-Е_10	Rose Farm, Hamlet Hill, Roydon, CM19 5JU	Roydon	Traveller	No	No	No	No	No	No	No	Proceed	Site is entirely or partially unconstrained by Major Policy constraints.
T-E_11	Ashview, Hamlet Hill, Roydon, Essex, CM19 5LA	Roydon	Traveller	No	No	No	No	No	No	No	Proceed	Site is entirely or partially unconstrained by Major Policy constraints.
T-SR-0533	The Conifers, Netherall Road, Glen Faba Road, Roydon, Essex, CM19 5JW	Roydon	Traveller	Yes	No	No	No	No	No	No	Proceed	Site is entirely or partially unconstrained by Major Policy constraints.
T-X_14	Roydon Lodge Chalet Estate, Roydon, Essex, CM19 5EF	Roydon	Traveller	No	No	No	No	No	No	No	Proceed	Site is entirely or partially unconstrained by Major Policy constraints.



1		
	Jan Charles Charles	
	and the second s	
The second se		
Carlo and a second and a second	ALE A	the I have the second
		The state of the second
		A start in the start in the

Report on Site Selection	Drawing No. EFDC-S3T-0019-Rev2	Content Results of Stage 3 and Stage 8.3 Assessment for	Legend
ARUP	Date: March 2018	Traveller Sites in Stapleford Abbotts Source: Esri, DigitalGlobe, GeoEye, Earthstar Geographics, CNES/Airbus DS, USDA,	Site pro
Epping Forest District Council	Scale: 1:14,500 @A3	USGS, AEX, Getmapping, Aerogrid, IGN, IGP, swisstopo and the GIS User Community. Contains Ordnance Survey & Royal Mail Data (c) Crown Copyright & Database Right 2016 EFDC License No: 100018534 2016	This legend shows only key m

Site proceeds to Stage 4/Stage 8.4

Parish Boundary

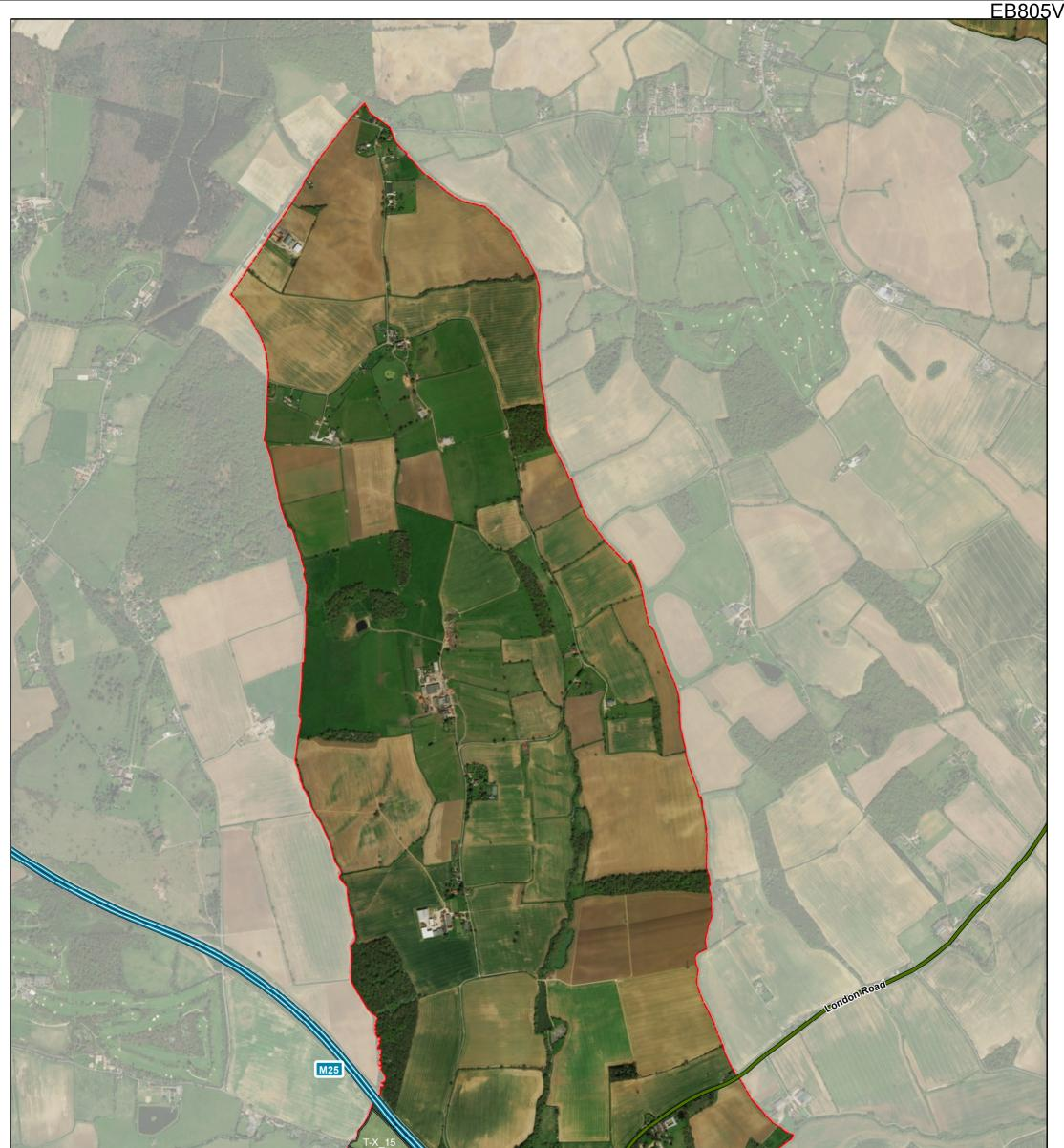
E89

Ν

This legend shows only key map symbology. A full legend can be found at the beginning of the Appendix.

## ARUP Appendix E1.5 Results of Stage 3 and Stage 8.3 Assessment for Traveller Sites in Stapleford Abbotts

Site Reference	Site Address	Parish	Primary Use	1. Site entirely located outside Settlement Buffer Zones	2. Site entirely constrained by Flood Risk Zone 3B	3. Sites is entirely constrained by an internationally designated sites of importance for biodiversity	4. Site is entirely constrained by County owned or managed wildlife site or Council owned or managed Local Nature Reserve		6. Site entirely constrained by HSE Consultation Zones Inner Zone	Overall	Stage 3 /Stage 8.3 Result	Stage 3/Stage 8.3 Justification
GRT-E_09	Pond View, Stapleford Abbotts	Stapleford Abbotts	Traveller	No	No	No	No	No	No	No	Proceed	Site is entirely or partially unconstrained by Major Policy constraints.
GRT-I_05	Pond View, Stapleford Abbotts	Stapleford Abbotts	Traveller	No	No	No	No	No	No	No	Proceed	Site is entirely or partially unconstrained by Major Policy constraints.
T-E_12	Valley View, Curtis Mill Lane, Stapleford Abbotts, Essex, RM4 1HS	Stapleford Abbotts	Traveller	Yes	No	No	No	No	No	No	Proceed	Site is entirely or partially unconstrained by Major Policy constraints.



Ongar/Road	

Report on Site Selection	Drawing No. EFDC-S3T-0017-Rev2	Content Traveller Sites for Stage 3 and Stage 8.3 Assessment						
ARUP	Date: March 2018	in Stapleford Tawney Source: Esri, DigitalGlobe, GeoEye, Earthstar Geographics, CNES/Alrbus DS, USDA, USGS, AEX, Getmapping, Aerogrid, IGN, IGP, swisstopo and the GIS User Community.						
Epping Forest District Council	Scale: 1:15,000 @A3	Contains Ordnance Survey & Royal Mail Data (c) Crown Copyright & Database Right 2016 EFDC License No: 100018534 2016	This legend					

### end

Site proceeds to Stage 4/Stage 8.4

Parish Boundary

end shows only key map symbology. A full legend can be found at the beginning of the Appendix.

Ν

E91

## ARUP Appendix E1.5 Results of Stage 3 and Stage 8.3 Assessment for Traveller Sites in Stapleford Tawney

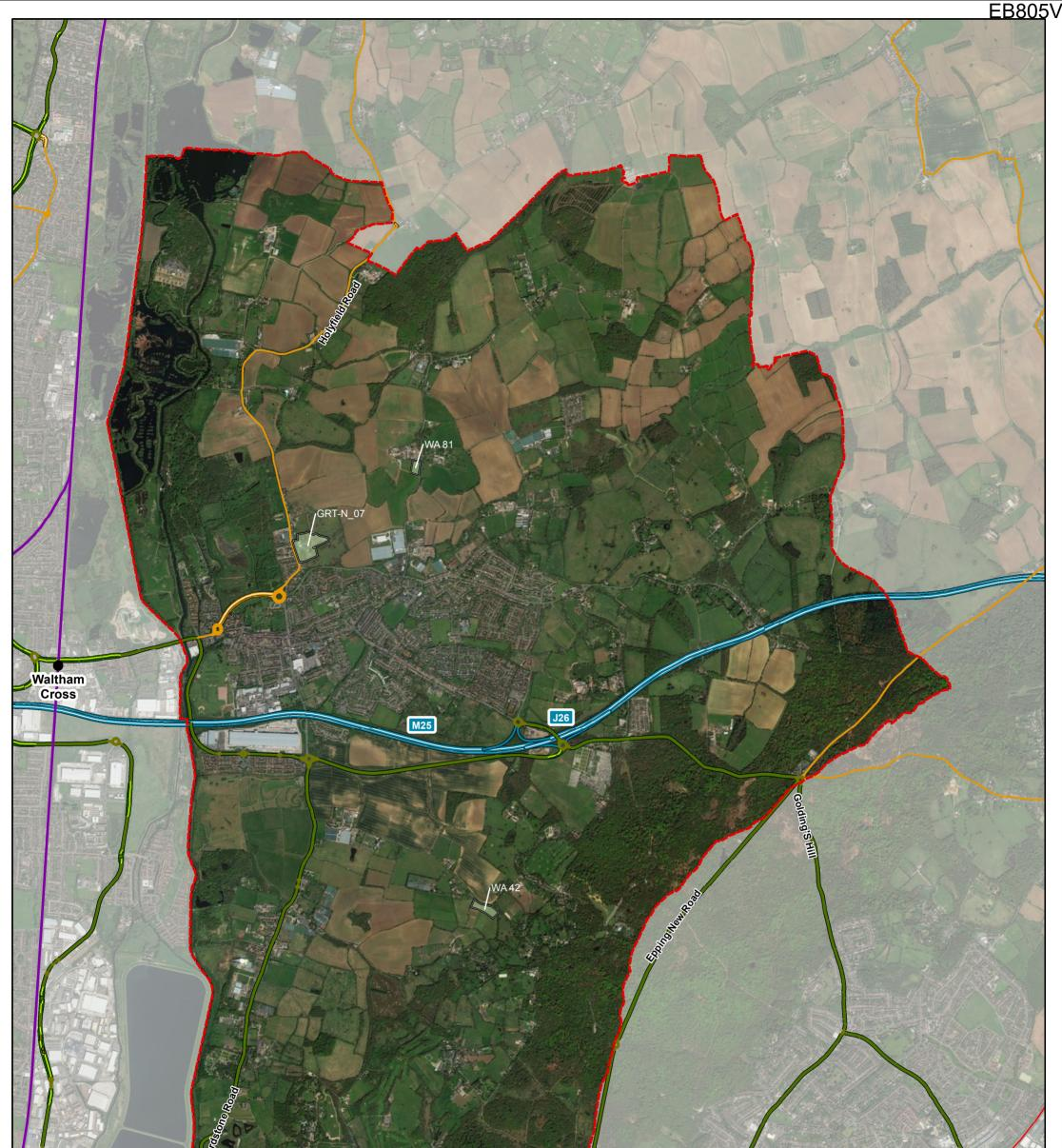
Site Reference	Site Address	Parish	Primary Use	1. Site entirely located outside Settlement Buffer Zones		3. Sites is entirely constrained by an internationally designated sites of importance for biodiversity	4. Site is entirely constrained by County owned or managed wildlife site or Council owned or managed Local Nature Reserve		6. Site entirely constrained by HSE Consultation Zones Inner Zone		Stage 3 /Stage 8.3 Result	Stage 3/Stage 8.3 Justification
T-X_15	Birchfield, Epping Lane, Stapleford Tawney, Essex, RM4 1ST	Stapleford Tawney	Traveller	Yes	No	No	No	No	No	No	Proceed	Site is entirely or partially unconstrained by Major Policy constraints.

<u>EB805</u>V Bury Lane Epping M25 High Road J6 / J27 Epinapaso 0 Copplee Row Theydon Bois GRT-N\_12 C M11 Golding:S:Hill Chachtellin OnganRoad Rectoryllane

		Debden	Roman Road
Report on Site Selection	Drawing No. EFDC-S3T-0007-Rev2	Content Results of Stage 3 and Stage 8.3 Assessment for	Legend
ARUP	Date: March 2018	Traveller Sites in Theydon Bois	Parish Boundary N
Epping Forest District Council	Scale: 1:17,500 @A3	Source: Esri, DigitalGlobe, GeoEye, Earthstar Geographics, CNES/Airbus DS, USDA, USGS, AEX, Getmapping, Aerogrid, IGN, IGP, swisstopo and the GIS User Community. Contains Ordnance Survey & Royal Mail Data (c) Crown Copyright & Database Right 2016 EFDC License No: 100018534 2016	Site proceeds to Stage 4/Stage 8.4         E93         This legend shows only key map symbology. A full legend can be found at the beginning of the Appendix.

# ARUP Appendix E1.5 Results of Stage 3 and Stage 8.3 Assessment for Traveller Sites in Theydon Bois

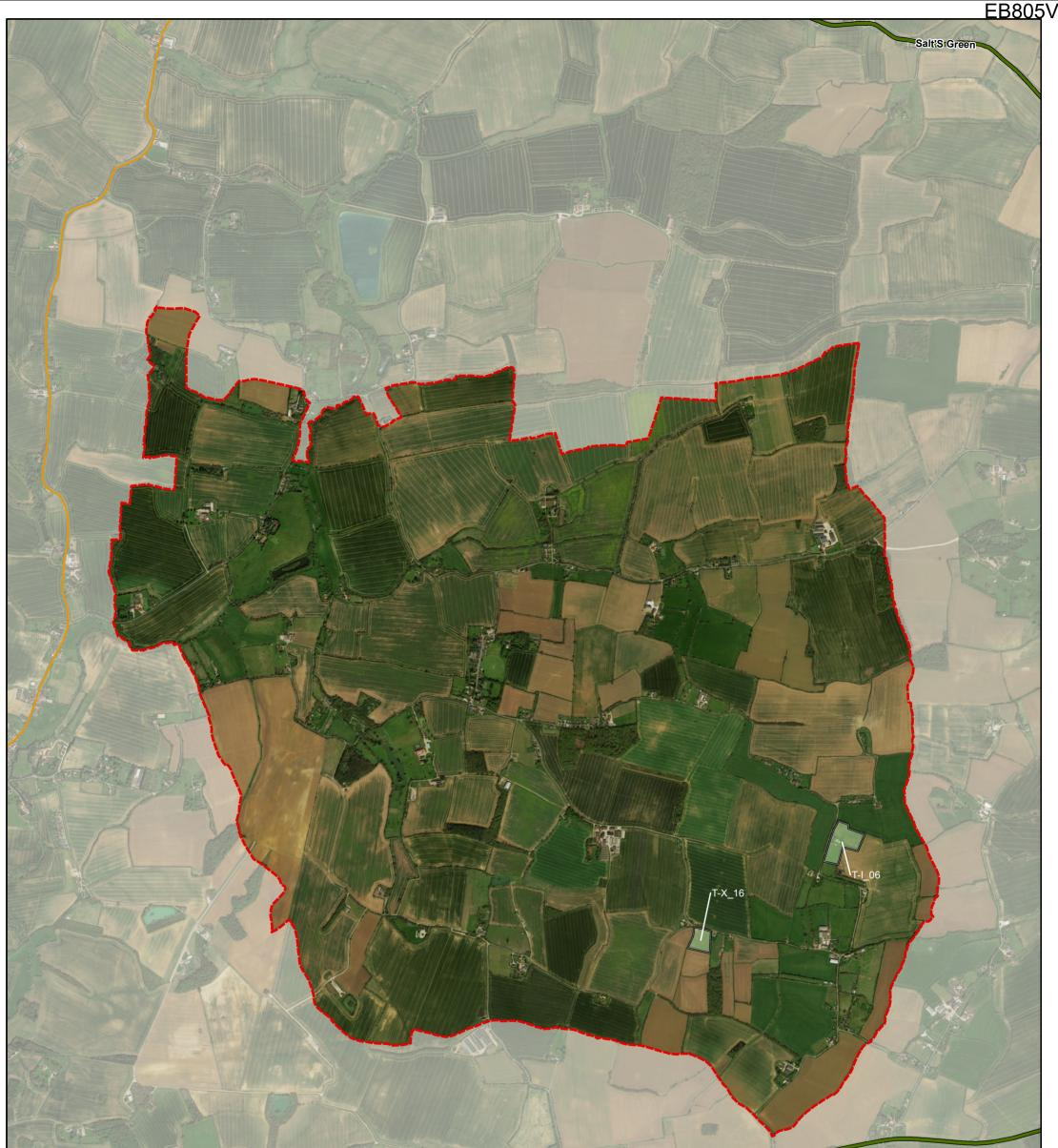
Site Reference	Site Address	Parish	Primary Use	1. Site entirely located outside Settlement Buffer Zones	2. Site entirely constrained by Flood Risk Zone 3B	3. Sites is entirely constrained by an internationally designated sites of importance for biodiversity	4. Site is entirely constrained by County owned or managed wildlife site or Council owned or managed Local Nature Reserve		6. Site entirely constrained by HSE Consultation Zones Inner Zone	Overall	Stage 3 /Stage 8.3 Result	Stage 3/Stage 8.3 Justification
GRT-N_12	Abridge Road, Theydon Garnon	Theydon Bois	Traveller	No	No	No	No	No	No	No	Proceed	Site is entirely or partially unconstrained by Major Policy constraints.



Leavalley Road		Raugers Frage	Debden Loughton
Report on Site Selection	Drawing No. EFDC-S3T-0008-Rev2	<b>Content</b> Results of Stage 3 and Stage 8.3 Assessment for Traveller Sites in Waltham Abbey	Legend
ARUP	Date: March 2018	Source: Esri, DigitalGlobe, GeoEye, Earthstar Geographics, CNES/Airbus DS, USDA,	Site proceeds to Stage 4/Stage 8.4
Epping Forest District Council	Scale: 1:30,000 @A3	USGS, AEX, Getmapping, Aerogrid, IGN, IGP, swisstopo and the GIS User Community. Contains Ordnance Survey & Royal Mail Data (c) Crown Copyright & Database Right 2016 EFDC License No: 100018534 2016	Parish Boundary       E95         This legend shows only key map symbology. A full legend can be found at the beginning of the Appendix.

## ARUP Appendix E1.5 Results of Stage 3 and Stage 8.3 Assessment for Traveller Sites in Waltham Abbey

Site Reference	Site Address	Parish	Primary Use	1. Site entirely located outside Settlement Buffer Zones	2. Site entirely constrained by Flood Risk Zone 3B	3. Sites is entirely constrained by an internationally designated sites of importance for biodiversity	4. Site is entirely constrained by County owned or managed wildlife site or Council owned or managed Local Nature Reserve		6. Site entirely constrained by HSE Consultation Zones Inner Zone	Overall	Stage 3 /Stage 8.3 Result	Stage 3/Stage 8.3 Justification
GRT-N_07	Yard/car park at rear Lea Valley Nursery, Crooked Mile, Waltham Abbey	Waltham Abbey	Traveller	No	No	No	No	No	No	No	Proceed	Site is entirely or partially unconstrained by Major Policy constraints.
WA 42	South-west side of Avey Lane, opposite the Pynest Green Lane junction	Waltham Abbey	Traveller	No	No	No	No	No	No	No	Proceed	Site is entirely or partially unconstrained by Major Policy constraints.
WA 81	West of Galleyhill Road, south of Breach Barns Lane junction and immediately south of Poultry Farm	Waltham Abbey	Traveller	No	No	No	No	No	No	No	Proceed	Site is entirely or partially unconstrained by Major Policy constraints.



	T
	- A
Chelmsford/Road	Y

Report on Site Selection	Drawing No. EFDC-S1-0022-Rev2	Content Results of Stage 3 and Stage 8.3 Assessment for Traveller Sites in Willingale	Legend			
ARUP	Date: March 2018	Source: Esri, DigitalGlobe, GeoEye, Earthstar Geographics, CNES/Airbus DS, USDA,	Site proceeds to Stage 4/Stage 8.4			
Epping Forest District Council	Scale: 1:20,000 @A3	<ul> <li>USGS, AEX, Getmapping, Aerogrid, IGN, IGP, swisstopo and the GIS User Community.</li> </ul>				

E97

Ν

# ARUP Appendix E1.5 Results of Stage 3 and Stage 8.3 Assessment for Traveller Sites in Willingale

Site Reference	Site Address	Parish	Primary Use	1. Site entirely located outside Settlement Buffer Zones	2. Site entirely constrained by Flood Risk Zone 3B	3. Sites is entirely constrained by an internationally designated sites of importance for biodiversity	4. Site is entirely constrained by County owned or managed wildlife site or Council owned or managed Local Nature Reserve		6. Site entirely constrained by HSE Consultation Zones Inner Zone	Overall	Stage 3 /Stage 8.3 Result	Stage 3/Stage 8.3 Justification
T-I_06	Greenacres, Walls Green, Bassett's Lane, Willingale, Ongar, Essex, CM5 0QN	Willingale	Traveller	Yes	No	No	No	No	No	No	Proceed	Site is entirely or partially unconstrained by Major Policy constraints.
T-X_16	Steers, Pigstye Green Road, Willingale, Ongar, Essex, CM5 0QF	Willingale	Traveller	Yes	No	No	No	No	No	No	Proceed	Site is entirely or partially unconstrained by Major Policy constraints.