Epping Forest District Council

Report on Site Selection

F1.2 Results of Stage 1 and Stage 6.1 Assessment

Legend - Stage 1/Stage 6.1 Employment Maps

Sites Basemap

Site does not proceed

Site proceeds to Stage 2/Stage 6.2

Баоотар

Parish Boundary

Motorway

A Road (Dual Carriageway)

A Road (Single Carriageway)

B Road

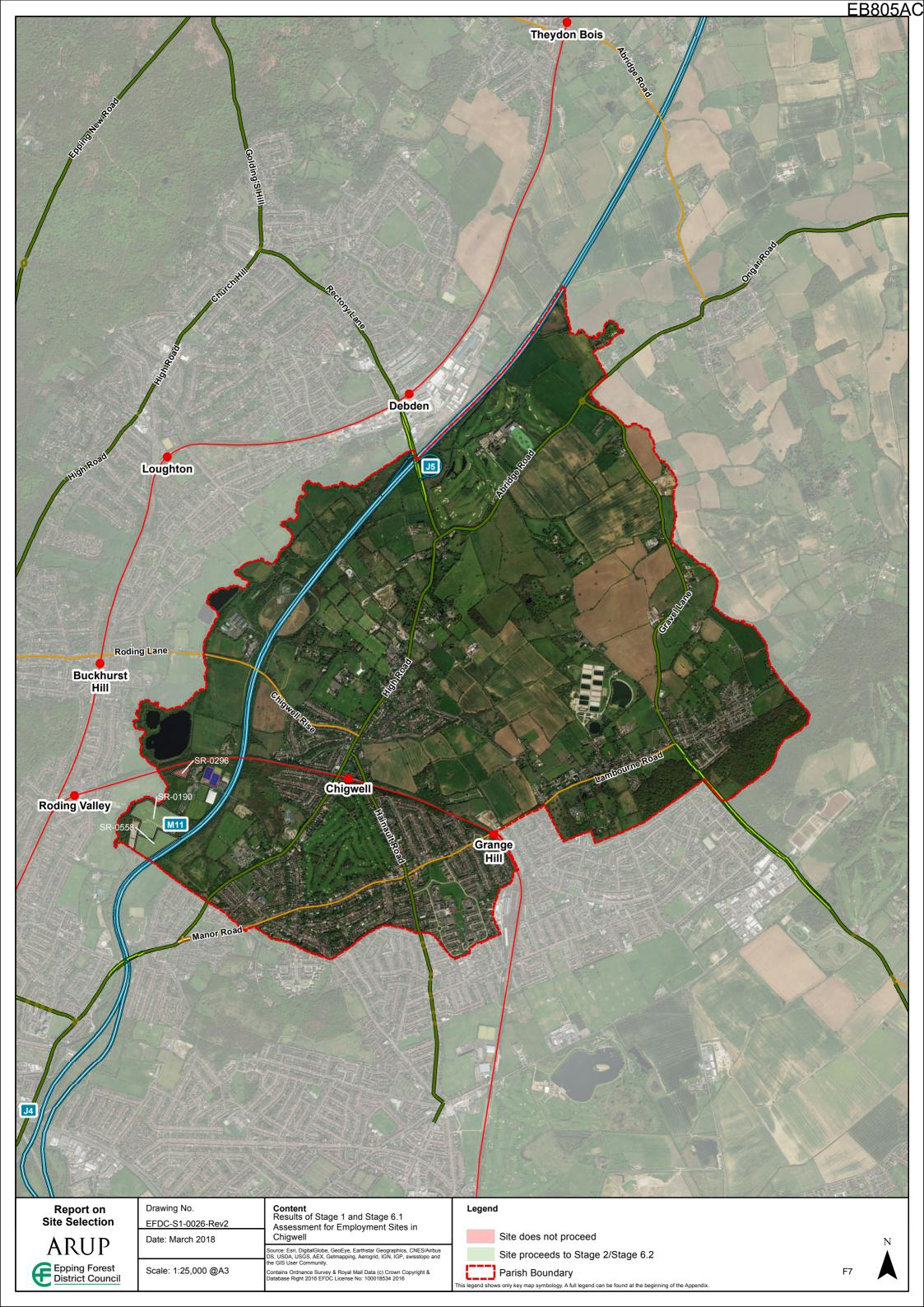
Railway Station

London Underground Station

National Rail

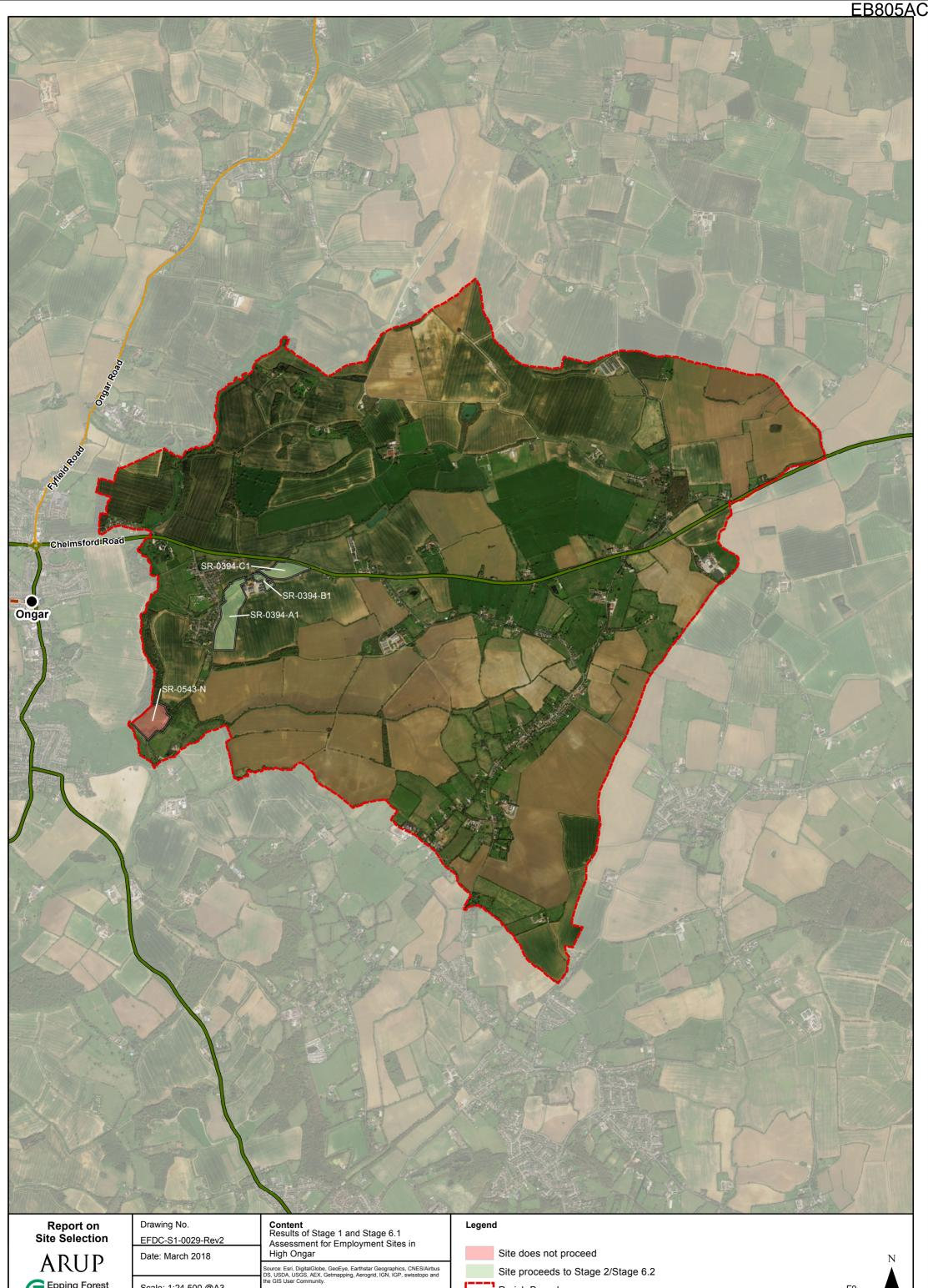
London Underground
Central Line

Epping Ongar
Heritage Railway



ARUP Appendix F1.2 Results of Stage 1 and Stage 6.1 Assessment for Employment Sites in Chigwell

Site Reference	Site Address	Parish	Primary Use	1. Site entirely located outside Settlement Buffer Zones	2. Site entirely constrained by Flood Risk Zone 3B	3. Sites is entirely constrained by an internationally designated sites of importance for biodiversity	4. Site is entirely constrained by County owned or managed wildlife site or Council owned or managed Local Nature Reserve		6. Site entirely constrained by HSE Consultation Zones Inner Zone	()verall	Stage 1 /Stage 6.1 Result	Stage 1/Stage 6.1 Justification
SR-0190	Land at Luxborough Lane, Chigwell, Essex, IG7 5AA	Chigwell	Employment	No	No	No	No	No	No	No	Proceed	Site is entirely or partially unconstrained by Major Policy constraints.
SR-0296	Land on the North Side of Luxborough Lane, Chigwell.	Chigwell	Employment	Yes	No	No	No	No	No	Yes	Does not proceed	Site is located outside Settlement Buffer Zones.
SR-0558	Land adjacent West Hatch Academy	Chigwell	Employment	No	No	No	No	No	No	No	Proceed	Site is entirely or partially unconstrained by Major Policy constraints.



Epping Forest
District Council

Scale: 1:24,500 @A3 Contains Ordnance Survey & Royal Mail Data (c) Crown Copyright & Database Right 2016 EFDC License No: 100018534 2016 Parish Boundary

This legend shows only key map symbology. A full legend can be found at the beginning of the Appendix

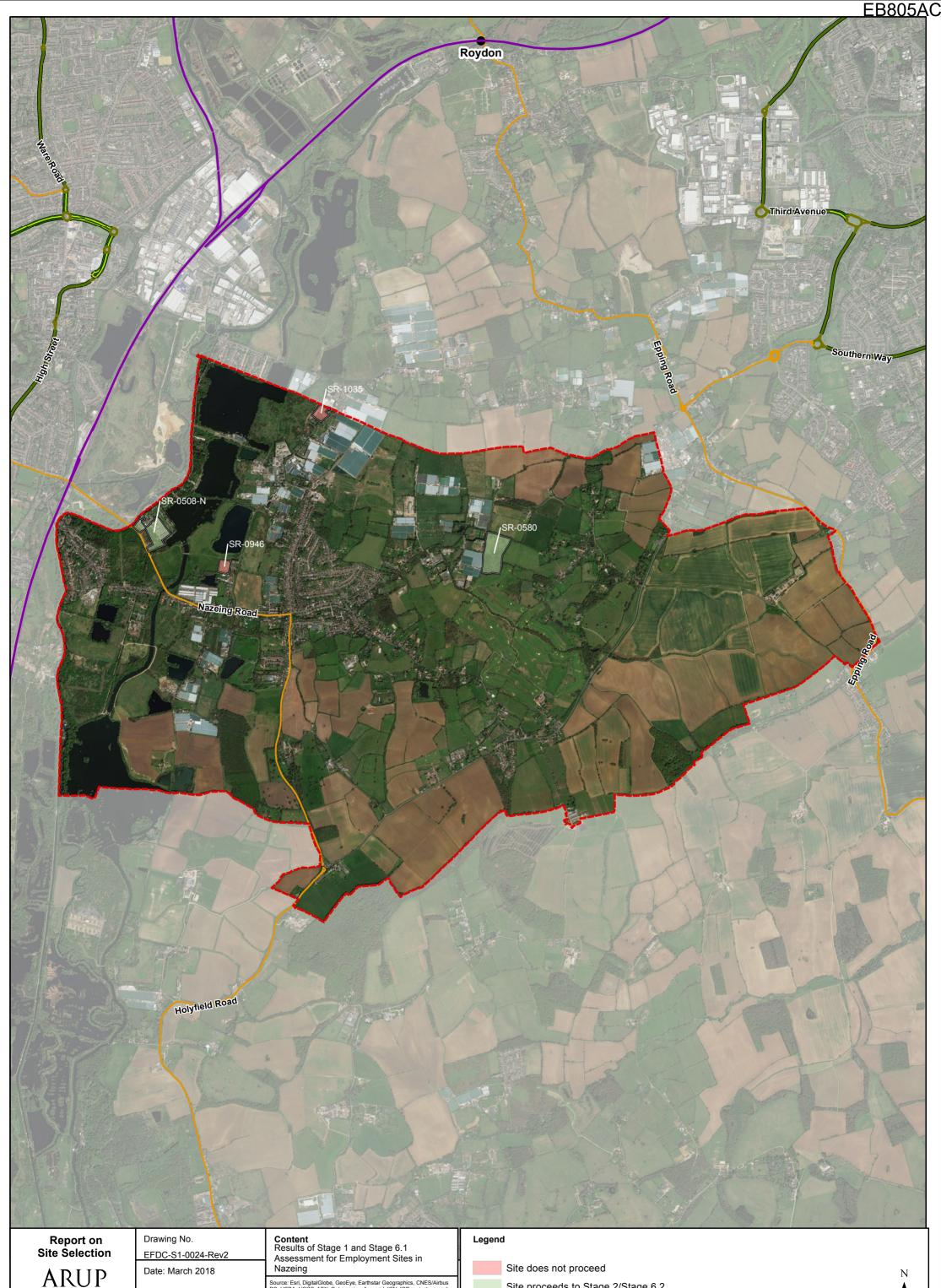
ARUP Appendix F1.2 Results of Stage 1 and Stage 6.1 Assessment for Employment Sites in High Ongar

Site Reference	Site Address	Parish	Primary Use	1. Site entirely located outside Settlement Buffer Zones	2. Site entirely constrained by Flood Risk Zone 3B	3. Sites is entirely constrained by an internationally designated sites of importance for biodiversity	4. Site is entirely constrained by County owned or managed wildlife site or Council owned or managed Local Nature Reserve	5. Site entirely constrained by Epping Forest and its Buffer Land	6. Site entirely constrained by HSE Consultation Zones Inner Zone	Overall	Stage 1 /Stage 6.1 Result	Stage 1/Stage 6.1 Justification
SR-0394-A1	Land to East of High Ongar including Nash Hall Industrial Estate, High Ongar, CM5 9NL	High Ongar	Employment	No	No	No	No	No	No	No	Proceed	Site is entirely or partially unconstrained by Major Policy constraints.
SR-0394-B1	Land to East of High Ongar including Nash Hall Industrial Estate, High Ongar, CM5 9NL	High Ongar	Employment	No	No	No	No	No	No	No	Proceed	Site is entirely or partially unconstrained by Major Policy constraints.
SR-0394-C1	Land to East of High Ongar including Nash Hall Industrial Estate, High Ongar, CM5 9NL	High Ongar	Employment	No	No	No	No	No	No	No	Proceed	Site is entirely or partially unconstrained by Major Policy constraints.
SR-0543-N	Mill Lane, Ongar, CM5 0DN	High Ongar	Employment	Yes	No	No	No	No	No	Yes	Does not proceed	Site is located outside Settlement Buffer Zones.



ARUP Appendix F1.2 Results of Stage 1 and Stage 6.1 Assessment for Employment Sites in Loughton

Site Reference	Site Address	Parish	Primary Use	1. Site entirely located outside Settlement Buffer Zones	2. Site entirely constrained by Flood Risk Zone 3B	3. Sites is entirely constrained by an internationally designated sites of importance for biodiversity	4. Site is entirely constrained by County owned or managed wildlife site or Council owned or managed Local Nature Reserve		6. Site entirely constrained by HSE Consultation Zones Inner Zone	Overall	Stage 1 /Stage 6.1 Result	Stage 1/Stage 6.1 Justification
EMP-0002b	Land to rear of Langston Road Industrial Estate and West of M25, Loughton, IG10 3DQ	Loughton	Employment	No	No	No	No	No	No	No	Proceed	Site is entirely or partially unconstrained by Major Policy constraints.
SR-0325	Loughton, Langston Road North	Loughton	Employment	No	No	No	No	No	No	No	Proceed	Site is entirely or partially unconstrained by Major Policy constraints.



ARUP Epping Forest
District Council

Scale: 1:25,000 @A3

Source: Esri, DigitalGlobe, GeoEye, Earthstar Geographics, CNES/Airbus DS, USDA, USGS, AEX, Getmapping, Aerogrid, IGN, IGP, swisstopo and the GIS User Community.

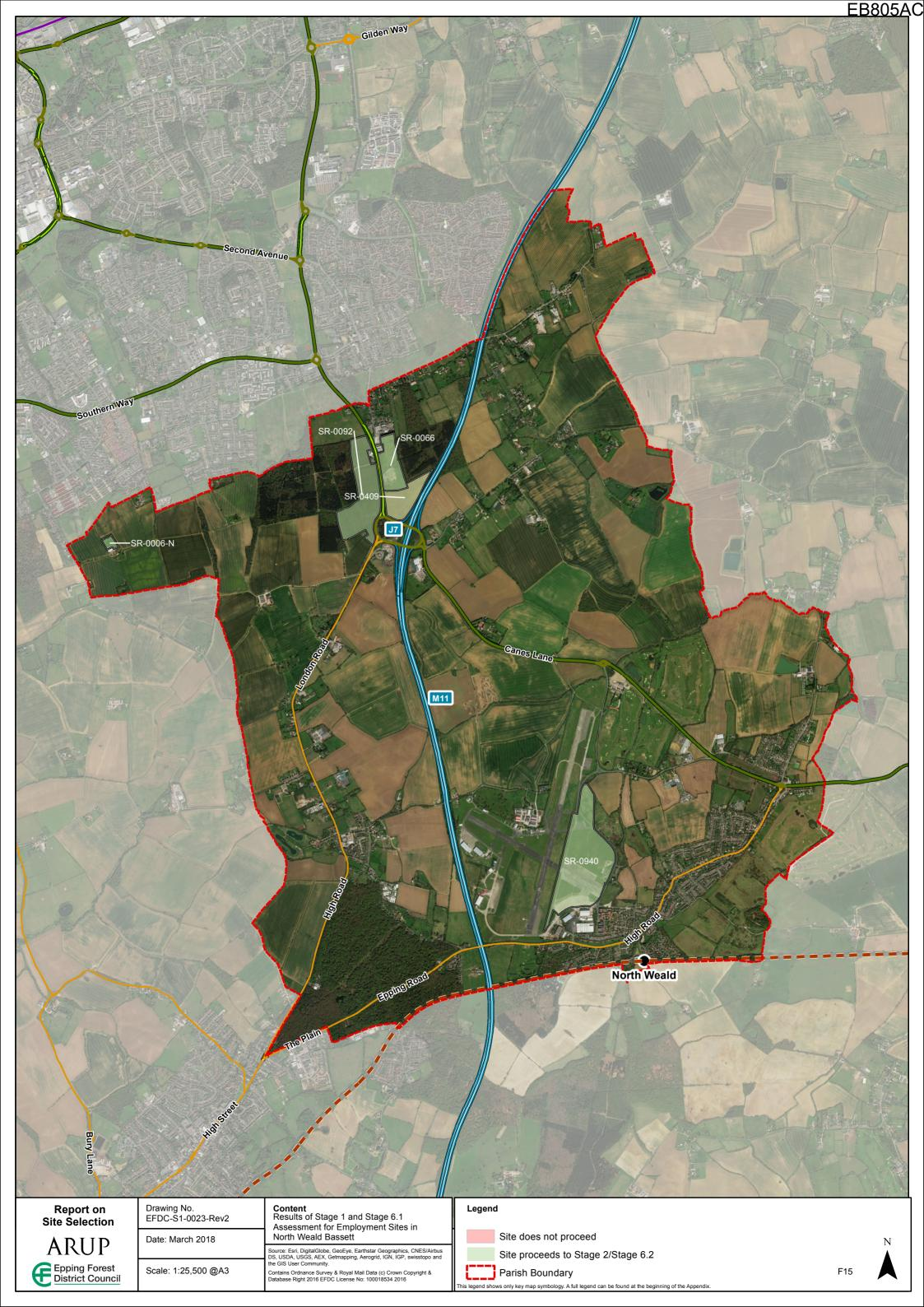
Contains Ordnance Survey & Royal Mail Data (c) Crown Copyright & Database Right 2016 EFDC License No: 100018534 2016

Site proceeds to Stage 2/Stage 6.2 Parish Boundary

This legend shows only key map symbology. A full legend can be found at the beginning of the Appendix.

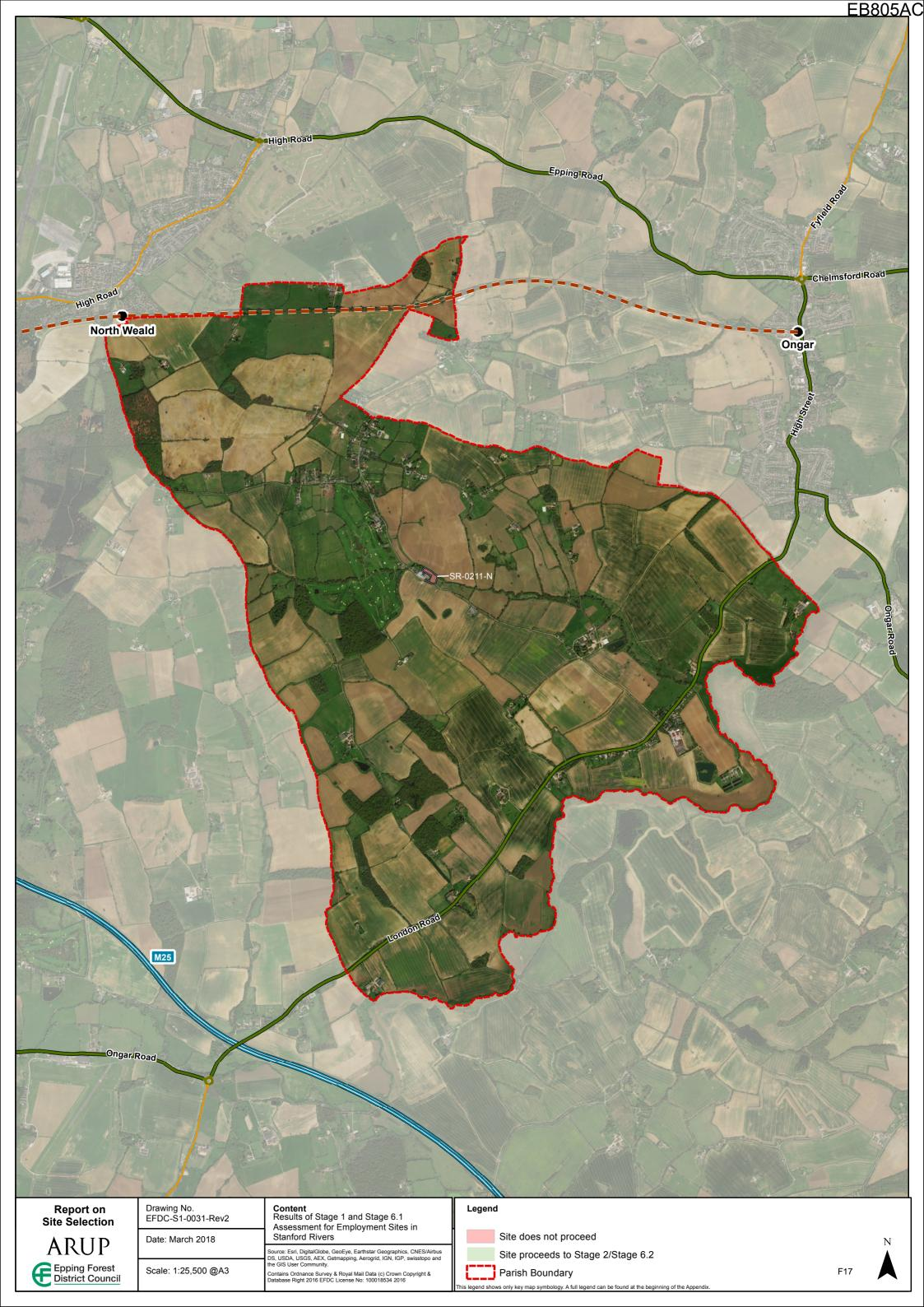
ARUP Appendix F1.2 Results of Stage 1 and Stage 6.1 Assessment for Employment Sites in Nazeing

Site Reference	Site Address	Parish	Primary Use	1. Site entirely located outside Settlement Buffer Zones	2. Site entirely constrained by Flood Risk Zone 3B	3. Sites is entirely constrained by an internationally designated sites of importance for biodiversity	4. Site is entirely constrained by County owned or managed wildlife site or Council owned or managed Local Nature Reserve		6. Site entirely constrained by HSE Consultation Zones Inner Zone	Overall	Stage 1 /Stage 6.1 Result	Stage 1/Stage 6.1 Justification
SR-0508-N	Nazeing Bridge Works / Glassworks, Nazeing New Road, Broxbourne, EN10 6SY	Nazeing	Employment	No	No	No	No	No	No	No	Proceed	Site is entirely or partially unconstrained by Major Policy constraints.
SR-0580	Land at 42 Hoe Lane, Nazeing, EN9 2RG	Nazeing	Employment	No	No	No	No	No	No	No	Proceed	Site is entirely or partially unconstrained by Major Policy constraints.
SR-0946	Broxlea Nursery, Nursery Road, Nazeing, Essex, EN9 2JE	Nazeing	Employment	Yes	No	No	No	No	No	Yes	Does not proceed	Site is located outside Settlement Buffer Zones.
SR-1035	Land at Sedge Green, Nazeing, Essex, CM19 5JR	Nazeing	Employment	Yes	No	No	No	No	No	Yes	Does not proceed	Site is located outside Settlement Buffer Zones.



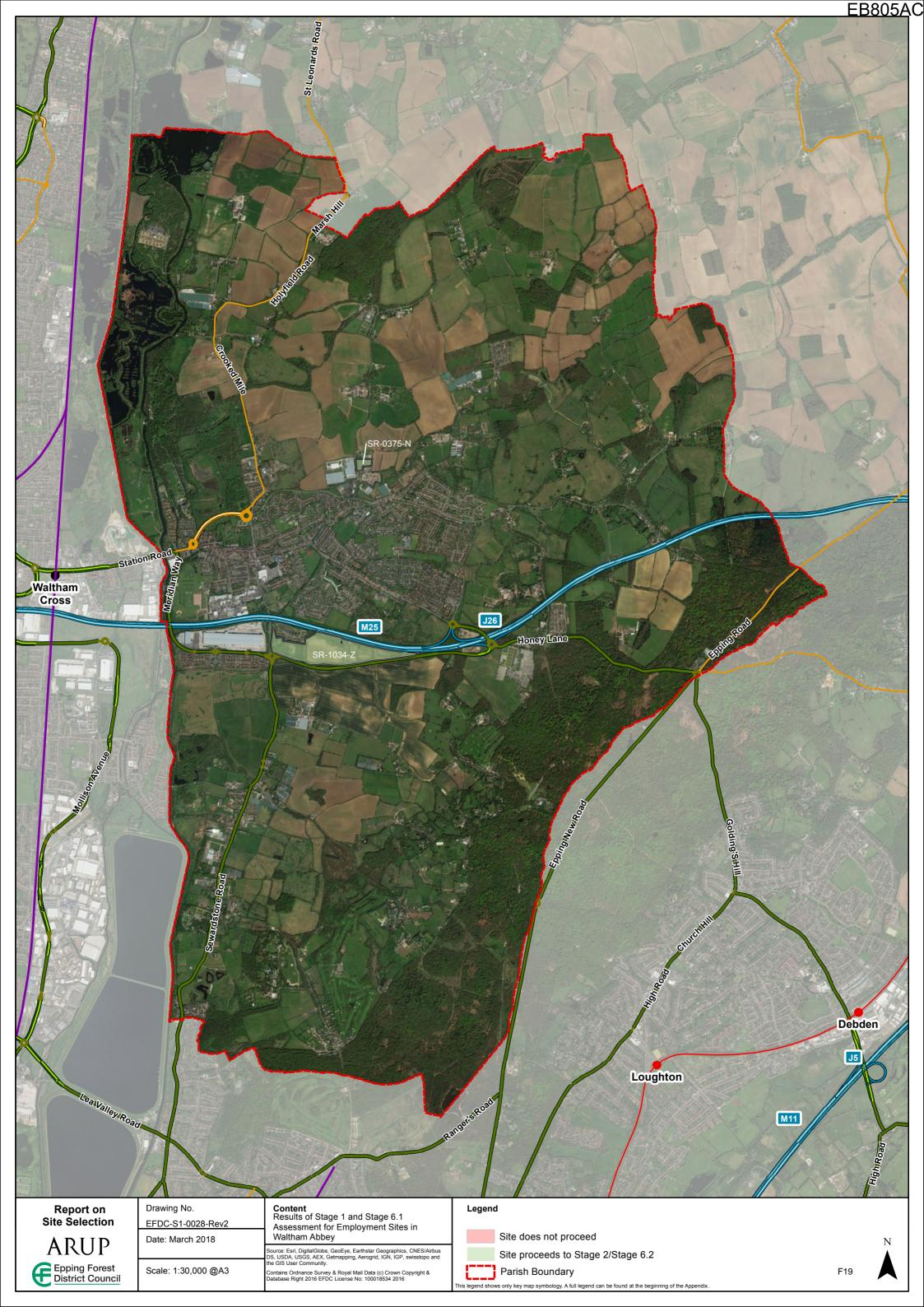
ARUP Appendix F1.2 Results of Stage 1 and Stage 6.1 Assessment for Employment Sites in North Weald Bassett

Site Reference	Site Address	Parish	Primary Use	1. Site entirely located outside Settlement Buffer Zones	2. Site entirely constrained by Flood Risk Zone 3B	3. Sites is entirely constrained by an internationally designated sites of importance for biodiversity	4. Site is entirely constrained by County owned or managed wildlife site or Council owned or managed Local Nature Reserve	5. Site entirely constrained by Epping Forest and its Buffer Land	6. Site entirely constrained by HSE Consultation Zones Inner Zone	Overall	Stage 1 /Stage 6.1 Result	Stage 1/Stage 6.1 Justification
SR-0006-N	Dorrington Farm, Rye Hill Road, Harlow, Essex, CM18 7JF	North Weald Bassett	Employment	No	No	No	No	No	No	No	Proceed	Site is entirely or partially unconstrained by Major Policy constraints.
SR-0940	North Weald Airfield, North Weald, CM16 6HR	North Weald Bassett	Employment	No	No	No	No	No	No	No	Proceed	Site is entirely or partially unconstrained by Major Policy constraints.
SR-0066	Harlow Park Nursery, London Road, North Weald Bassett	North Weald Bassett	Employment	No	No	No	No	No	No	No	Proceed	Site is entirely or partially unconstrained by Major Policy constraints.
SR-0092	Latton Park, London Road, Harlow	North Weald Bassett	Employment	No	No	No	No	No	No	No	Proceed	Site is entirely or partially unconstrained by Major Policy constraints.
SR-0409	Land at J7 of M11	North Weald Bassett	Employment	No	No	No	No	No	No	No	Proceed	Site is entirely or partially unconstrained by Major Policy constraints.



ARUP Appendix F1.2 Results of Stage 1 and Stage 6.1 Assessment for Employment Sites in Stanford Rivers

Site Reference	Site Address	Parish	Primary Use	1. Site entirely located outside Settlement Buffer Zones		3. Sites is entirely constrained by an internationally designated sites of importance for biodiversity	4. Site is entirely constrained by County owned or managed wildlife site or Council owned or managed Local Nature Reserve			Overall	Stage 1 /Stage 6.1 Result	Stage 1/Stage 6.1 Justification
SR-0211-N	Stewarts Farm, School Road, Stanford Rivers, Ongar, Essex, CM5 9PT	Stanford Rivers	Employment	Yes	No	No	No	No	No	Yes	Does not proceed	Site is located outside Settlement Buffer Zones.



ARUP Appendix F1.2 Results of Stage 1 and Stage 6.1 Assessment for Employment Sites in Waltham Abbey

Site Reference	Site Address	Parish	Primary Use	1. Site entirely located outside Settlement Buffer Zones	2. Site entirely constrained by Flood Risk Zone 3B	3. Sites is entirely constrained by an internationally designated sites of importance for biodiversity	4. Site is entirely constrained by County owned or managed wildlife site or Council owned or managed Local Nature Reserve	5. Site entirely constrained by Epping Forest and its Buffer Land	6. Site entirely constrained by HSE Consultation Zones Inner Zone	Overall	Stage 1 /Stage 6.1 Result	Stage 1/Stage 6.1 Justification
SR-0375-N	Galley Hill Road Industrial Estate, Waltham Abbey, EN9 2AG	Waltham Abbey	Employment	No	No	No	No	No	No	No	Proceed	Site is entirely or partially unconstrained by Major Policy constraints.
SR-1034-Z	Land adjacent to the north of A121, south of Waltham Abbey, EN9 3AA	Waltham Abbey	Employment	No	No	No	No	No	No	No	Proceed	Site is entirely or partially unconstrained by Major Policy constraints.