E1.4 Results of Stage 3 Assessment



ARUP Appendix E1.4
Results of Stage 3 Assessment for Traveller Sites in **Epping**

Site Reference	Site Address	Parish	Primary Use	1. Site entirely located outside Settlement Buffer Zones	constrained by Flood	internationally	4. Site is entirely constrained by County owned or managed wildlife site or Council owned or managed Local Nature Reserve	constrained by Epping		Overall	Site status	Justification
E 12	South of Stonards Hill, NW of Epping rail line	Epping	Traveller	No	No	No	No	No	No	No	Proceed	Site is entirely or partially unconstrained.



ARUP Appendix E1.4
Results of Stage 3 Assessment for Traveller Sites in

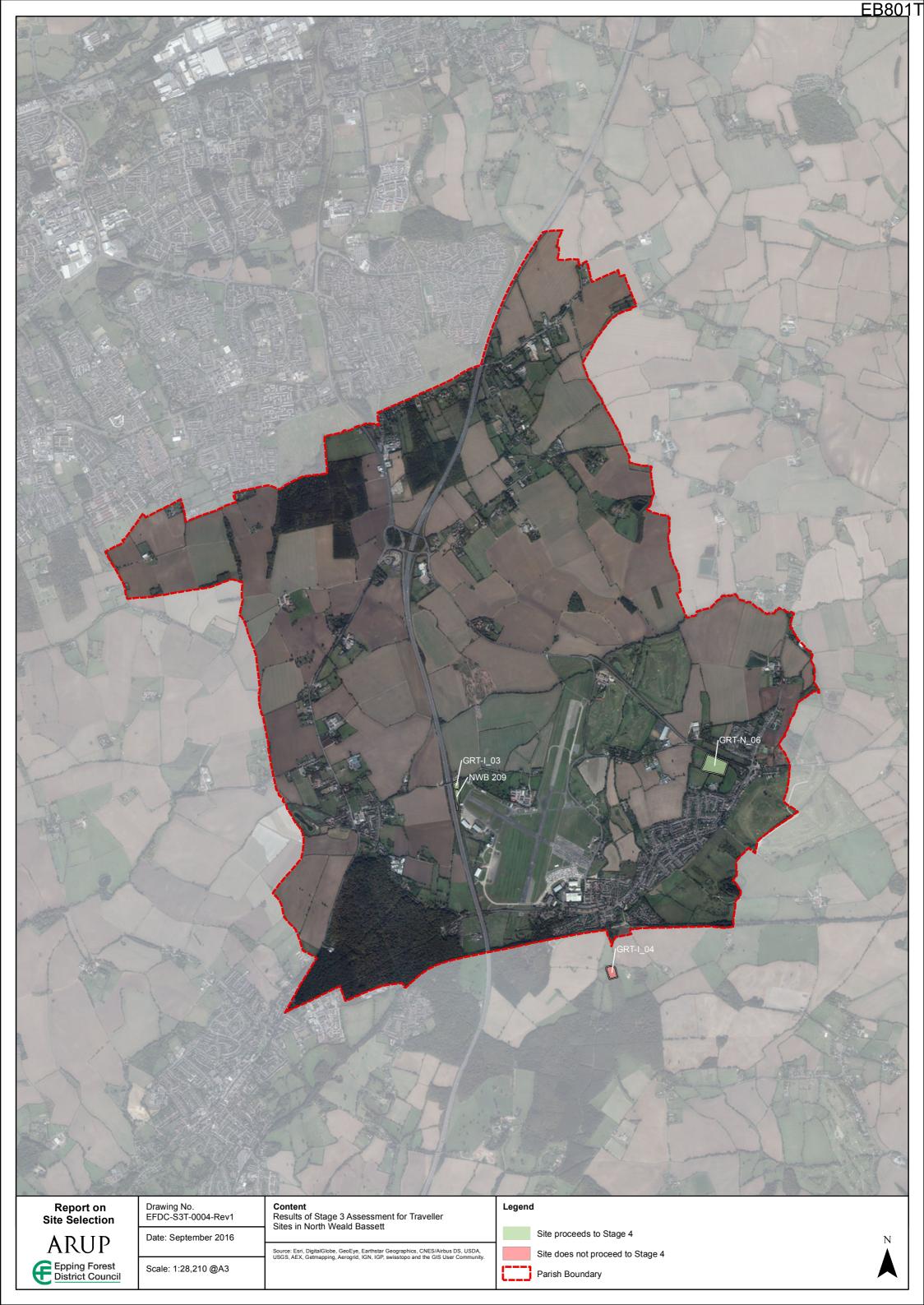
Moreton, Bobbingworth and the Lavers

Site Reference	Site Address	Parish	Primary Use	1. Site entirely located outside Settlement Buffer Zones	2. Site entirely constrained by Flood Risk Zone 3B or 3A	internationally	4. Site is entirely constrained by County owned or managed wildlife site or Council owned or managed Local Nature Reserve	constrained by Epping		Overall	Site status	Justification
GRT-I_09	Lakeview, Moreton	Moreton, Bobbingworth and the Lavers	Traveller	No	No	No	No	No	No	No	Proceed	Site is entirely or partially unconstrained.



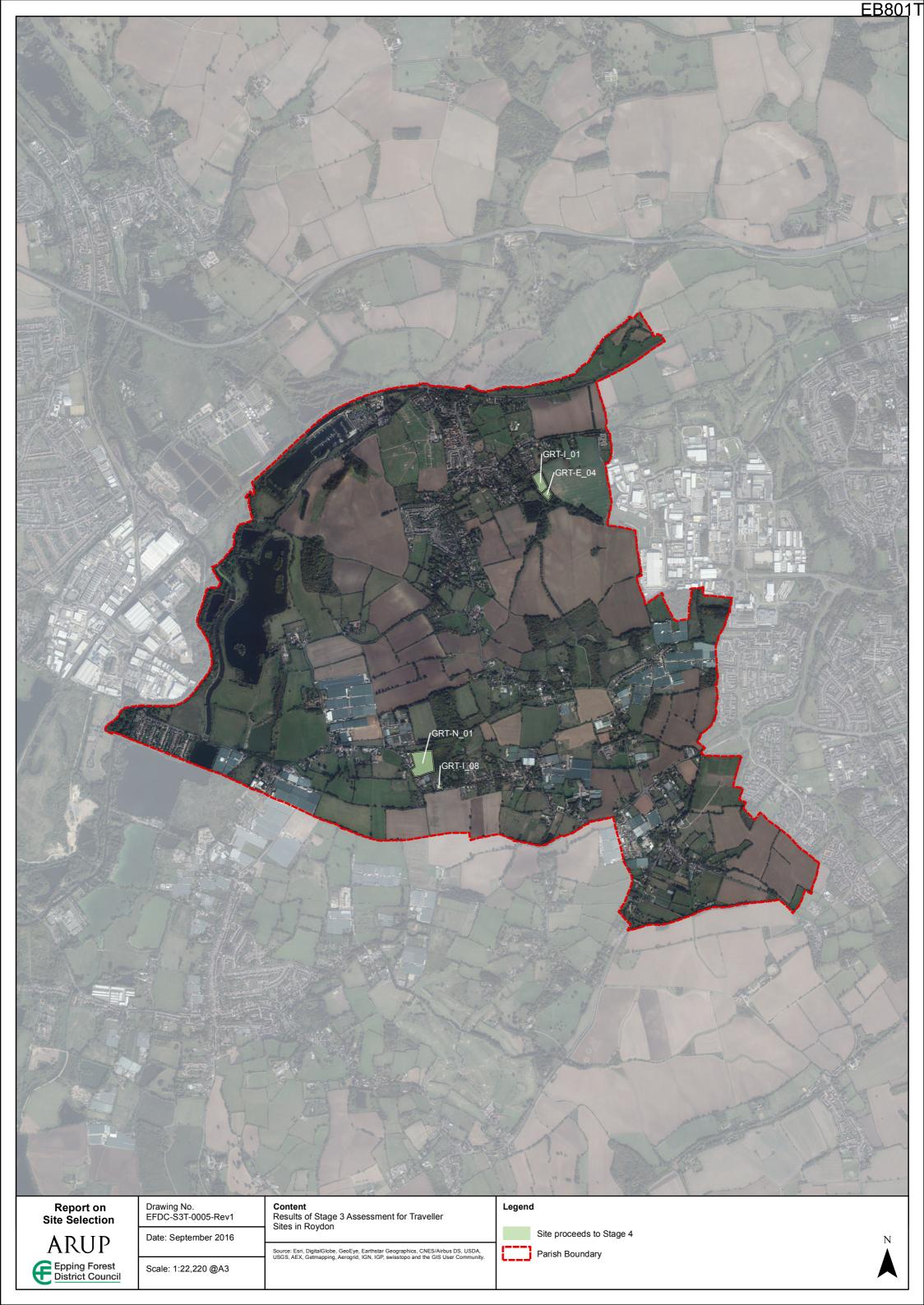
ARUP Appendix E1.4
Results of Stage 3 Assessment for Traveller Sites in Nazeing

Site Reference	Site Address	Parish	Primary Use	1. Site entirely located outside Settlement Buffer Zones	2. Site entirely constrained by Flood Risk Zone 3B or 3A	internationally	4. Site is entirely constrained by County owned or managed wildlife site or Council owned or managed Local Nature Reserve	constrained by Epping Forest and its Buffer		Overall	Site status	Justification
GRT-E_07	Stoneshot View, Nazeing	Nazeing	Traveller	No	No	No	No	No	No	No	Proceed	Site is entirely or partially unconstrained.
GRT-I_02	James Mead, Waltham Road	Nazeing	Traveller	Yes	No	No	No	No	No	Yes	Does not proceed	Site is located entirely outside Settlement Buffer Zones
SR-0168	Green Leaves Nursery	Nazeing	Traveller	No	No	No	No	No	No	No	Proceed	Site is entirely or partially unconstrained.



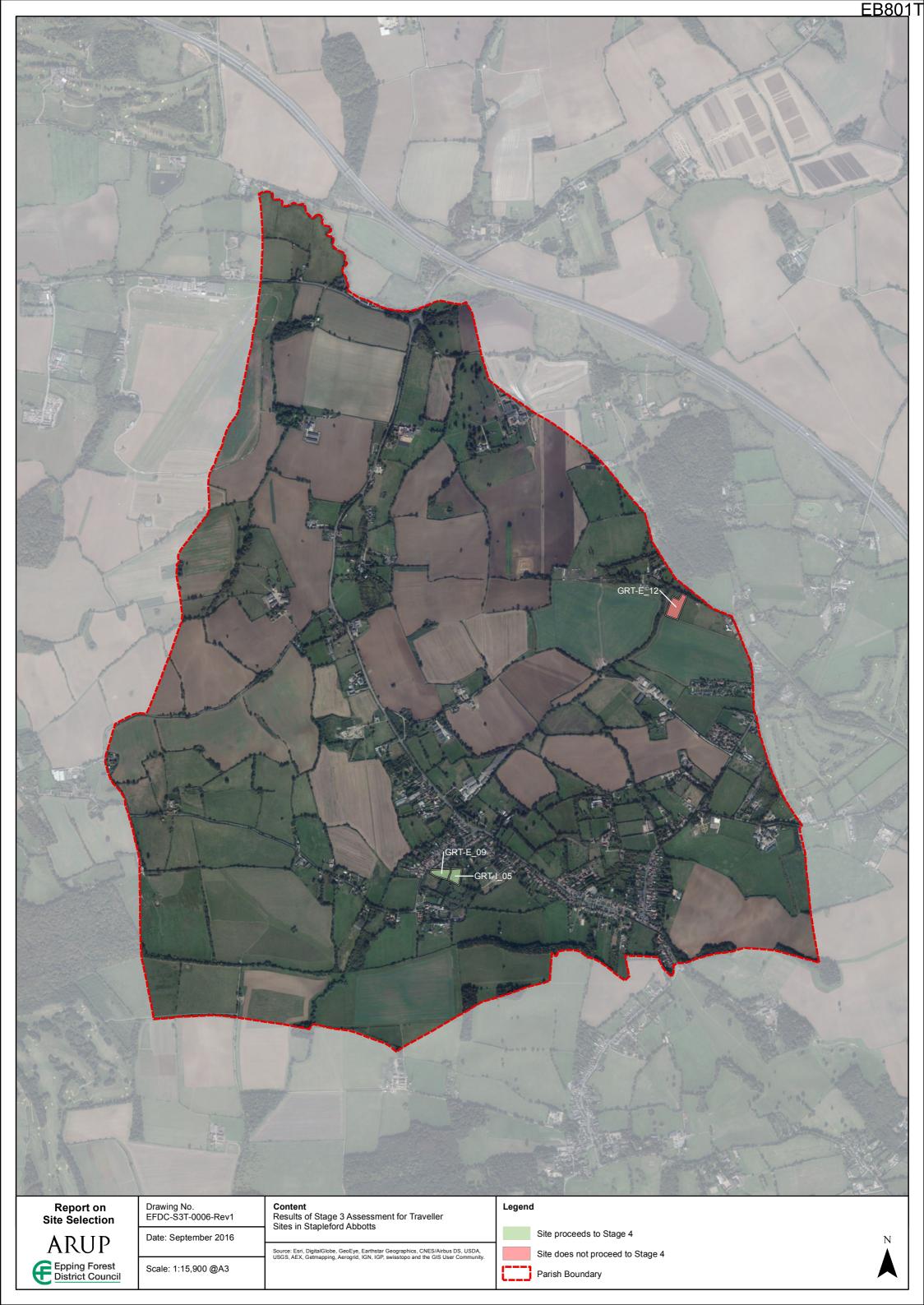
ARUP Appendix E1.4 Results of Stage 3 Assessment for Traveller Sites in North Weald Bassett

Site Reference	Site Address	Parish	Primary Use	1. Site entirely located outside Settlement Buffer Zones	2. Site entirely constrained by Flood Risk Zone 3B and 3A	designated sites of	4. Site is entirely constrained by County owned or managed wildlife site or Council owned or managed Local Nature Reserve	Forest and its Buffer		Overall	Site status	Justification
NWB 209	South of Weald Hall Lane, east of M11	North Weald Bassett	Traveller	No	No	No	No	No	No	No	Proceed	Site is entirely or partially unconstrained.
GRT-I_03	Small Meadow, Thornwood	North Weald Bassett	Traveller	No	No	No	No	No	No	No	Proceed	Site is entirely or partially unconstrained.
GRT-I_04	Carisbrook, North Weald Bassett	North Weald Bassett	Traveller	Yes	No	No	No	No	No	Yes	Do not proceed	Site is located outside Settlement Buffer Zone
GRT-N_06	West of Tylers Green, NWB	North Weald Bassett	Traveller	No	No	No	No	No	No	No	Proceed	Site is entirely or partially unconstrained.



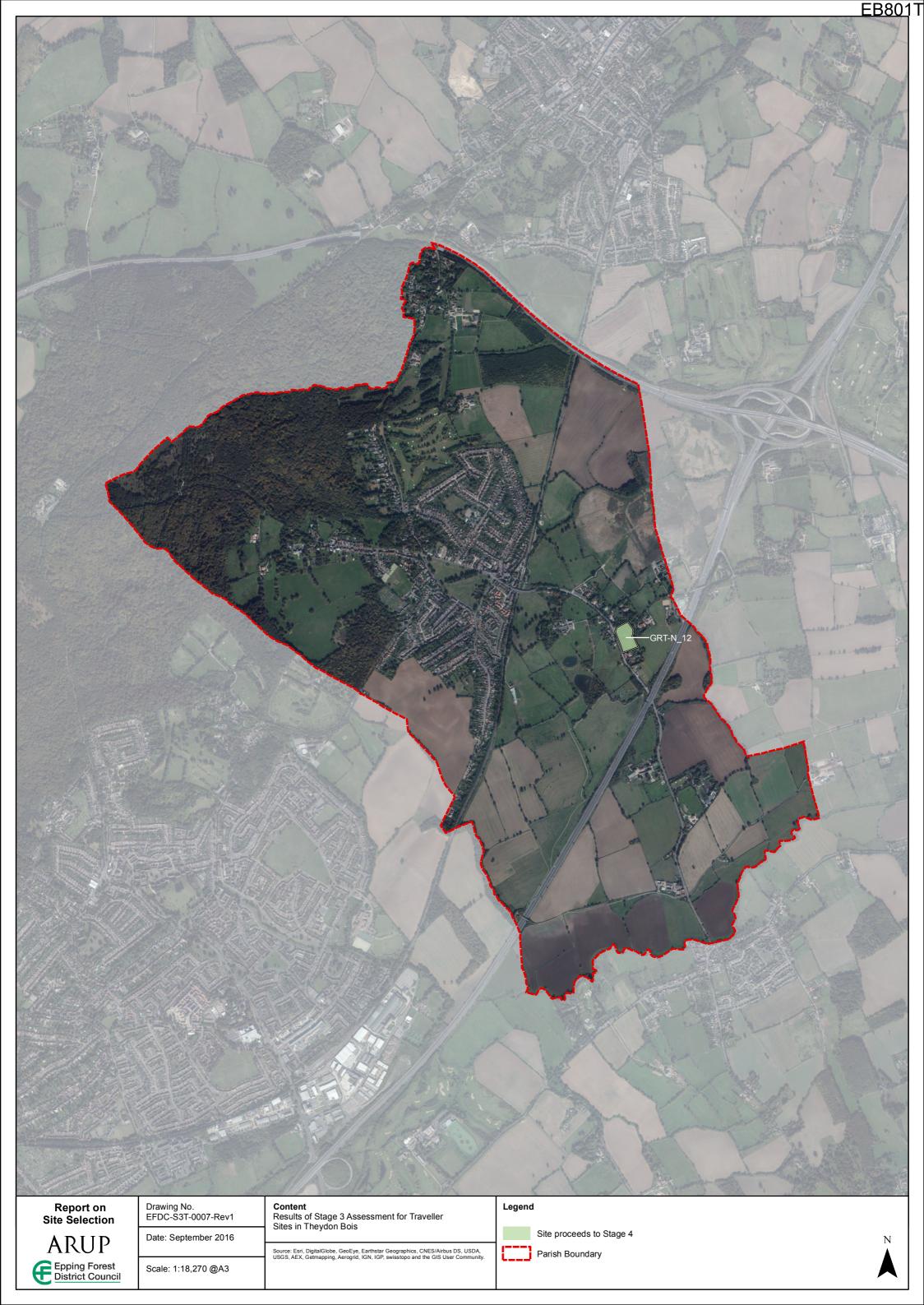
ARUP Appendix E1.4 Results of Stage 3 Assessment for Traveller Sites in Roydon

Site Reference	Site Address	Parish	Primary Use	1. Site entirely located outside Settlement Buffer Zones	2. Site entirely constrained by Flood Risk Zone 3B and 3A	internationally	4. Site is entirely constrained by County owned or managed wildlife site or Council owned or managed Local Nature Reserve	Forest and its Buffer	6. Site entirely constrained by HSE Consultation Zones Inner Zone	Overall	Site status	Justification
GRT-E_04	Moores Estate, Roydon	Roydon	Traveller	No	No	No	No	No	No	No	Proceed	Site is entirely or partially unconstrained.
GRT-I_01	Moores Estate, Roydon	Roydon	Traveller	No	No	No	No	No	No	No	Proceed	Site is entirely or partially unconstrained.
GRT-I_08	Sons Nursery, Hamlet Hill	Roydon	Traveller	No	No	No	No	No	No	No	Proceed	Site is entirely or partially unconstrained.
GRT-N_01	Paradise Farm, Hamlet Hill	Roydon	Traveller	No	No	No	No	No	No	No	Proceed	Site is entirely or partially unconstrained.



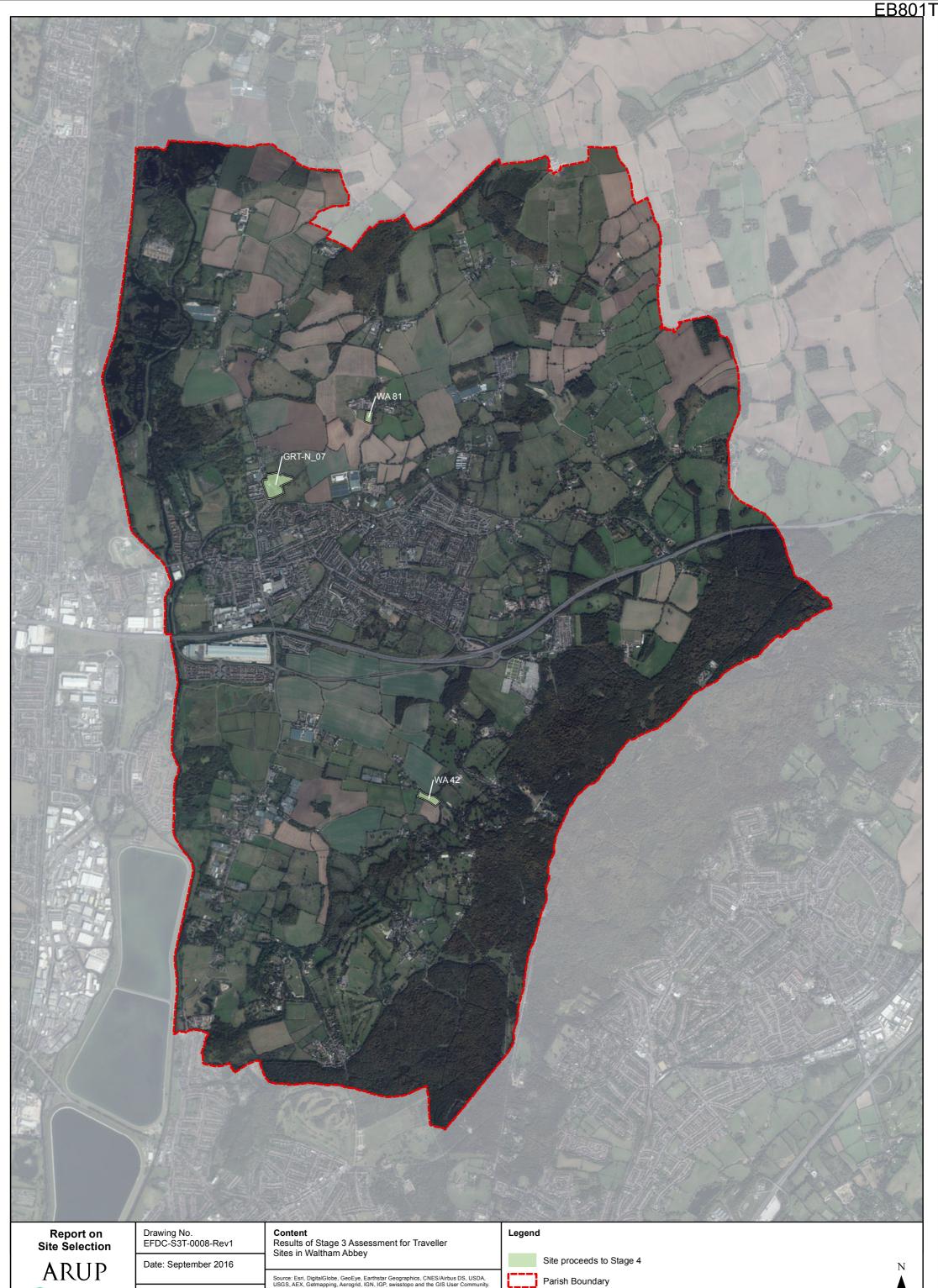
ARUP Appendix E1.4 Results of Stage 3 Assessment for Traveller Sites in Stapleford Abbotts

Site Reference	Site Address	Parish	Primary Use	1. Site entirely located outside Settlement Buffer Zones	2. Site entirely constrained by Flood Risk Zone 3B and 3A	internationally	4. Site is entirely constrained by County owned or managed wildlife site or Council owned or managed Local Nature Reserve	constrained by Epping		Overall	Site status	Justification
GRT-E_09	Pond View, Stapleford Abbotts	Stapleford Abbotts	Traveller	No	No	No	No	No	No	No	Proceed	Site is entirely or partially unconstrained.
GRT-E_12	Valley View, Stapleford Abbotts	Stapleford Abbotts	Traveller	Yes	No	No	No	No	No	Yes	Does not proceed	Site is located outside Settlement Buffer Zones.
GRT-I_05	Pond View, Stapleford Abbotts	Stapleford Abbotts	Traveller	No	No	No	No	No	No	No	Proceed	Site is entirely or partially unconstrained.



ARUP Appendix E1.4 Results of Stage 3 Assessment for Traveller Sites in Theydon Bois

Site Reference	Site Address	Parish	Primary Use	1. Site entirely located outside Settlement Buffer Zones		internationally	4. Site is entirely constrained by County owned or managed wildlife site or Council owned or managed Local Nature Reserve	constrained by Epping Forest and its Buffer	6. Site entirely constrained by HSE Consultation Zones Inner Zone	Overall	Site status	Justification
GRT-N_12	Abridge Road, Theydon Garnon	Theydon Bois	Traveller	No	No	No	No	No	No	No	Proceed	Site is entirely or partially unconstrained.



ARUP Epping Forest
District Council

Scale: 1:30,620 @A3

Source: Esri, DigitalGlobe, GeoEye, Earthstar Geographics, CNES/Airbus DS, USDA, USGS, AEX, Getmapping, Aerogrid, IGN, IGP, swisstopo and the GIS User Community





ARUP Appendix E1.4
Results of Stage 3 Assessment for Traveller Sites in Waltham Abbey

Site Reference	Site Address	Parish	Primary Use	1. Site entirely located outside Settlement Buffer Zones	2. Site entirely constrained by Flood Risk Zone 3B and 3A	3. Sites is entirely constrained by an internationally designated sites of importance for biodiversity.	4. Site is entirely constrained by County owned or managed wildlife site or Council owned or managed Local Nature Reserve		6. Site entirely constrained by HSE Consultation Zones Inner Zone	Overall	Site status	Justification
WA 81	West of Galleyhill Road	Waltham Abbey	Traveller	No	No	No	No	No	No	No	Proceed	Site is entirely or partially unconstrained.
GRT-N_07	Yard/car park at rear Lea Valley Nursery Crooked Mile, Waltham Abbey	Waltham Abbey	Traveller	No	No	No	No	No	No	No	Proceed	Site is entirely or partially unconstrained.
WA 42	South west side of Avey Lane, opposite the Pynest Green Lane junction	Waltham Abbey	Traveller	No	No	No	No	No	No	No	Proceed	Site is entirely or partially unconstrained.